#### RESOLUTION NO. 2023-04-028R

## A RESOLUTION APPROVING AN INTERGOVERNMENTAL AGREEMENT CONCERNING BONEYARD CREEK PROJECT

WHEREAS, the City of Urbana (the "Urbana") is an Illinois municipal corporation and a home rule unit of local government pursuant to Section 6 of Article VII of the Illinois Constitution of 1970 and the statutes of the State of Illinois; and,

WHEREAS, the Urbana & Champaign Sanitary District (the "UCSD") is a body politic organized under the authority of the Sanitary District Act of 1917; and,

WHEREAS, Section 10 of Article VII of the Illinois Constitution of 1970 and the Illinois Intergovernmental Cooperation Act, 5 ILCS 220/1 et seq. enable the parties to enter into and execute agreements among themselves and provide authority for intergovernmental cooperation; and

WHEREAS, the Parties have identified a need for certain improvements and stabilization of the Boneyard Creek bank; and,

WHEREAS, the identified improvements and stabilization are necessary for the protection of the bank from further erosion and negatively impacting UCSD sewer facilities; and,

WHEREAS, the Parties desire to enter into an Intergovernmental Agreement concerning the Boneyard Creek Project.

NOW, THEREFORE, BE IT RESOLVED by the City Council of the City of Urbana, Illinois, as follows:

#### Section 1.

The Intergovernmental Agreement between Urbana and UCSD concerning the Boneyard Creek Project, which is attached hereto and incorporated by reference herein, shall be and hereby is authorized and approved.

#### Section 2.

The Mayor of the City of Urbana, Illinois, shall be and hereby is authorized to execute and deliver and the City Clerk of the City of Urbana, Illinois, shall be and hereby is authorized to attest to said execution of said Agreement as so authorized and approved for and on behalf of the City of Urbana, Illinois.

PASSED BY THE CITY COUNCIL this \_\_24th\_\_ day of

AYE: Wu, Evans, Hursey, Kolisetty, Bishop, Wilken

NAY: None

Phyllis D. Clark

ABSTENTIONS: None

APPROVED BY THE MAYOR this 2 day of \_\_\_

Diane Wolfe Marlin, Mayor

# AN INTERGOVERNMENTAL AGREEMENT PROVIDING FOR COOPERATION IN THE CREEK BANK STABILIZATION OF SEGMENT #3 OF THE BONEYARD CREEK

This Intergovernmental Agreement (hereinafter, the "Agreement"), including any exhibits and attachments appended hereto and incorporated herein, is made and entered into as of this 2<sup>nd</sup> day of May, 2023 by and between the Urbana & Champaign Sanitary District, an Illinois Municipal Corporation (hereinafter, the "Sanitary District") and the City of Urbana, an Illinois Municipal Corporation (hereafter, the "City").

WHEREAS, Section 10 of Article VII of the Illinois Constitution of 1970 and the Illinois Intergovernmental Cooperation Act, 5 ILCS 220/1 *et seq*. enable the parties hereto to make and enter into agreements by and between themselves and provide authority for intergovernmental cooperation; and,

WHEREAS, the creek bank in Segment #3 of the Boneyard Creek between Race Street and Broadway Avenue has eroded away exposing the Sanitary District's 1923 Interceptor sewer pipe; and,

WHEREAS, the City plans to install rip-rap armoring, boulders, rock, and j-hooks to stabilize the creek bank in Segment #3 protecting the Sanitary District's interceptor sewer from future erosion and bank loss; and,

WHEREAS, the Sanitary District and its constituents will benefit directly from the contemplated Boneyard Segment #3 Bank Stabilization Project, and thus it is appropriate for the Sanitary District to contribute funds to cover certain Project costs.

NOW therefore, in consideration of the exchange of good, valuable and mutual consideration which each party hereto acknowledges as having in hand received and for the

exchange of the terms, provisions and conditions contained in this Agreement, the parties hereto agree as follows:

- 1. The City is authorized to act as contracting agent for and on behalf of itself and the Sanitary District to do that which is reasonably necessary to undertake the Project in consultation with the Sanitary District. In performance of said undertaking the City will comply with all laws relating to the services it is to provide pursuant to this Agreement.
- 2. Exhibit A (which consists of pertinent pages the Boneyard Creek Segment #3

  Bank Stabilization project plans and bid opening tabulation) attached hereto shall be and hereby is incorporated into and made a part of this Agreement as if fully set forth herein, for the purpose of specifically defining the scope of the Project. Provisions set forth in Exhibit A may be modified and/or supplemented as contemplated in Paragraph 4 of this Agreement.
- 3. Notwithstanding anything to the contrary provided for in this Agreement, the Sanitary District shall reimburse the City for construction costs for the Boneyard Creek Segment #3 Bank Stabilization Project based on contract unit prices for the project.
- 4. The Sanitary District and the City acknowledge that during the course of the Project it may become necessary to issue change orders to the City's contract with the successful bidder to address unforeseen conditions and/or additional work requests. The City agrees to provide the Sanitary District's Executive Director with an opportunity to review and approve or object to change orders that are directly related to work and improvements to the Boneyard Creek Segment #3 Bank Stabilization Project prior to approval by the City. If the Sanitary Executive Director approves any change order directly related to work and improvements to the Boneyard Creek Segment #3 Bank Stabilization Project, the Sanitary District shall be responsible for the additional cost(s) set forth in the change order. If the Sanitary District's Executive

Director does not approve a proposed change order to the Boneyard Creek Segment #3 Bank Stabilization Project, and the Sanitary District and the City do not agree to modification of the proposed change order, the City may not proceed with the change order in the form submitted to the Sanitary District.

- 5. The City shall make all payments to the Project contractor in accordance with the contract entered into with the winning bidder. The Sanitary District shall promptly reimburse the City for the Sanitary District's portion of the Project costs, including any change orders related to Boneyard Creek Segment #3 Bank Stabilization Project as provided in paragraph 4 above, paid by the City. In any event, the Sanitary District shall make payment to the City within sixty (60) days of receipt of an invoice from the City; provided payment shall be subject to approval of the Sanitary District's Director of Engineering, which approval shall not be unreasonably withheld or delayed.
  - 6. Notice given hereunder shall be given to:

City at: The Sanitary District at:

Delivery: Public Works Director Executive Director

Urbana Public Works Department Urbana & Champaign Sanitary District

706 South Glover Avenue 1100 East University Avenue

Urbana, IL 61802 Urbana, IL 61802

Mail: (same as above) Executive Director

Urbana & Champaign Sanitary District

P.O. Box 669 Urbana, IL 61803

Notice shall be deemed effective:

a. If given by First Class Mail, four (4) days after placement with the U.S. Postal Service if placed in a properly addressed and stamped envelope.

- b. If given by courier service, the day after delivery if the courier service provides, whether in hardcopy or electronically, a receipt stating that delivery was made.
- c. If sent by certified mail, return receipt requested, upon mailing.
- 7. In the event either party to this Agreement defaults (the "Defaulting Party") on any of its obligations provided in this Agreement, the other party (the "Non-Defaulting Party") shall give the Defaulting Party notice of any such default. All Notices of Default shall be in writing, describe the nature of the default and specify the paragraph of this Agreement or the exhibit designation and paragraph therein claimed to be in default. The Defaulting Party shall have seven (7) calendar days in which to (i) cure the default, (ii) provide a written statement to the Non-Defaulting Party which explains why the Defaulting Party is not in default; or (iii) provide the Non-Defaulting Party with a reasonable timetable in which it will cure the default if the same cannot reasonably be cured within the said seven (7) calendar-day period.
- 8. In the event of a dispute between the parties regarding the withholding of any approval, any terms provided for in this Agreement or any exhibit attached hereto and made a part hereof, or the performance of any obligation provided for in this Agreement, the parties shall meet face-to-face in an effort to resolve their dispute. If such face-to-face resolution effort fails, the parties to this Agreement shall agree to and shall participate in good faith in mediation. Should mediation fail, either party shall have the right to file and maintain an action in the Circuit Court for the Sixth Judicial Circuit, Champaign County, Illinois seeking the relief which the filing party deems appropriate. Any dispute regarding the construction, interpretation or application of any term contained in this Agreement or any exhibit appended hereto and any breach hereof shall be governed by the laws of the State of Illinois and Sanitary District ordinances.

9. City will agree to protect, save, defend, indemnify, and hold harmless the Sanitary District from and against any and all expenses, damages, claims, suits, action, judgments, and/or costs whatsoever, including attorney's fees, arising out of, or in any connected with, any claim or action arising out City's performance under this Agreement. The provisions of this section shall survive any termination or expiration of this Agreement. The provisions of this section shall survive any termination or expiration of this Agreement.

IN WITNESS WHEREOF, the City and the District have executed this Agreement.

CITY OF URBANA

By Diane Marlin - Mayor

Date: Muj 2, 2023

URBANA & CHAMPAIGN SANITARY DISTRICT

By Sensifer Putman – Board President

Date: May 2, 2023



### **CONSTRUCTION PLANS**

City of Urbana, Illinois

# **Boneyard Creek Segment 3 Bank Stabilization**

#### LOCATION MAP



#### UTILITY INFORMATION



#### **PERMITS**

THIS WORK WILL BE PERFORMED UNDER THE ILLINOIS CJEPARTMENT OF NATURAL RESOURCES PERMIT NUMBER S'AUTHORIZING MINOR SHORELINE, STREAM BANK, AND CHANNEL PROTECTION ACTIVITIES AND THE U.S. ARMY CORPS OF ENGINEERING NATIONWIDE PERMIT NUMBER 13 AUTHORIZING BANK STABILIZATION.

#### INDEX OF DRAWINGS

NO.	SHEET NAME	DATE	REVISION DATE	REVISION
C0,0	COVER SHEET	08/05/2022	03/23/2023	04/08/2023
CQ.1	GENERAL NOTES & LEGENDS	08/05/2022	03/23/2023	04/06/2023
C1.0	EXISTING TOPOGRAPHY & DEMOLITION PLAN	08/05/2022	03/23/2023	
C2.0	SITE PLAN	08/05/2022	03/23/2023	04/08/2023
C3.0	CHANNEL CROSS SECTIONS	08/05/2022	03/23/2023	
C3.1	CHANNEL CROSS SECTIONS	08/05/2022	03/23/2023	
C4.0	SITE DETAILS	08/05/2022	03/23/2023	
C4.1	SITE DETAILS	08/05/2022	03/23/2023	04/06/2023

APPROVED 20 23

CITY ENGINEER

CITY OF URBANA

#### PROFESSIONAL REGISTRATIONS



DATE: 08/05/2022 REVISION DATES: 03/23/2023, 04/06/2023

Design Firm Registration #184001856

PROJECT NO.: 0220721.00

2211 West Bradley Avenue - Champaign, Illinois 61821 - Phone: (217) 352-7408 / info@f-w.com

#### OWNER CITY OF URBAN TOR S GLOVER AVE URBANA, R. 61802 **GENERAL NOTES** GENERAL NOTES - AUTHORITY AND RESPONSIBILITY THE ENGINEER SHALL NOT BE RESPONSIBLE FOR THE MEANS, METHODS PROCEDURES, TECHNIQUES, OR SEQUENCES OF CONSTRUCTION, NOR SAFETY ON THE JOB SITE. NOR SHALL THE ENGINEER BE RESPONSIBLE FOR THE CONTRACTOR'S FAILURE TO CARRY OUT THE WORK IN ACCORDANCE WITH THE CONTRACT DOCUMENTS. NEITHER THE PROFESSIONAL ACTIVITIES OF THE ENGINEER NOR THE PRESENCE OF THE ENGINEER AT A CONSTRUCTION SITE SHALL RELIEVE THE CONTRACTOR OF THEIR OBLIGATIONS, DUTIES, AND RESPONSIBILITIES INCLUDING ANY HEALTH AND SAFETY PRECAUTIONS REQUIRED BY ANY REGULATORY AGENCIES. IN ADDITION, THE STANDARD SPECIFICATIONS FOR ROAD AND BRIDGE CONSTRUCTION SHALL BE MODIFIED AS FOLLOWS UNDER SECTION 105, ADD THE FOLLOWING SENTENCE NOTHING CONTAINED HEREIN SHALL RELIEVE CONTRACTOR OF ITS DUTY TO OBSERVE AND COMPLY WITH ALL APPLICABLE LAWS, NOR SHALL ENGINEER BE RESPONSIBLE FOR CONTRACTOR'S COMPLIANCE OR NON-COMPLIANCE WITH SUCH UNDER SECTION 107.01. ADD THE FOLLOWING SENTENCE: ENGINEER SHALL NOT BE RESPONSIBLE FOR CONTRACTOR'S DUTY TO OBSERVE AND COMPLY WITH THE PROVISIONS OF THIS SECTION, OR FOR CONTRACTOR'S FAILURE TO DO 80. S. TYPICAL CONSTRUCTION SEQUENCING INSTALL ROCK VANE CONTROL MEASURES. NOTE THAT TO AID IN SEDIMENT CONTROL IN-STREAM STRUCTURES SHALL BE INSTALLED FROM UPSTREAM TO DOWNSTREAM. THIS WILL ENCOURAGE DISTURBED SEDIMENT TO DROP OUT. HYDRO-SEED IMMEDIATELY FOLLOWING INSTALLATION OF ROCK VANE WEIR AND RIPRAP BANK C. GENERAL NOTES

2. (											
	BUILDING CHAMERS AT 405 H BROADWAY AVE, 401 H BROADWAY AVE, 402 N RACE ST AND THE CITY OF URBANA SHALL BE GIVEN WRITTEN NOTICE 46 HOURS PRIOR TO COMMENCEMENT OF ANY WORK ON THE BITE.										
	THE CO	EE RESPONSIBILITY OF THE CONTRACTOR TO REPAIR NATS, SERVALAS, CURSS AND GUTTERS AND ENTRA SURVEY OF THE CONSTRUCTION OF THE PROJECT, SU CEBERTS SHALL BE IN ACCORDANCE WITH IDOT STAL ANT WHERE APPLICABLE.	HCES DAMAG	ED DURING OR							
ITE	M NO.	PAYITEM	UNIT	OUANTIT							
ITEI	M NO.	PAY ITEM CLEARING VEGETATION	UNIT L.S.	QUANTIT 1							
ITE	-		_	-							
ITEI	1	CLEARING VEGETATION REMOVAL OF GABIONS AND SOIL BAGS	L.S.	1							
ITEI	2	CLEARING VEGETATION	L.S.	1 9							
ITEI	2 3	CLEARING VEGETATION REMOVAL OF GABIONS AND SOIL BAGS ROCK VANE, FURNISH AND INSTALL J-HOOK, FURNISH AND INSTALL	L.S. C.Y. TON	9 45							
ITE	2 3 4	CLEARING VEGETATION REMOVAL OF GABIONS AND SOIL BAGS ROCK VANE, FURNISH AND INSTALL	L.S. C.Y. TON	1 9 45 60							
ITEI	1 2 3 4 5	CLEARING VEGETATION REMOVAL OF GABIONS AND SOIL BAGS ROCK VANE, FURNISH AND INSTALL J-HOOK, FURNISH AND INSTALL STONE RIPRAP GRADATION RR4	L.S. C.Y. TON TON S.Y.	1 9 45 60 253							
ITE	1 2 3 4 5 6	CLEARING VEGETATION REMOVAL OF GABIONS AND SOIL BAGS ROCK VANE, FURNISH AND INSTALL J-HOOK, FURNISH AND INSTALL STONE RIPRAP GRADATION RR4 COIR LOG	L.S. C.Y. TON TON S.Y. L.F.	9 45 60 253 77							
ITE	1 2 3 4 5 6 7	CLEARING VEGETATION REMOVAL OF GABIONS AND SOIL BAGS ROCK VANE, FURNISH AND INSTALL J-HOOK, FURNISH AND INSTALL STONE RIPRAP GRADATION RR4 COIR LOG BOULDERS	L.S. C.Y. TON TON S.Y. L.F. EACH	1 9 45 60 253 77 5							
ITEI	1 2 3 4 5 6 7 8	CLEARING VEGETATION REMOVAL OF GABIONS AND SOIL BAGS ROCK VANE, FURNISH AND INSTALL J-HOOK, FURNISH AND INSTALL STONE RIPRAP GRADATION RR4 COIR LOG BOULDERS FURNISHED EXCAVATION	L.S. C.Y. TON TON S.Y. L.F. EACH C.Y.	1 9 45 60 253 77 5							
ITE	1 2 3 4 5 6 7 8	CLEARING VEGETATION REMOVAL OF GABIONS AND SOIL BAGS ROCK VANE, FURNISH AND INSTALL J-HOOK, FURNISH AND INSTALL STONE RIPRAP GRADATION RR4 COIR LOG BOULDERS FURNISHED EXCAVATION SANITARY PIPER REPARE	L.S. C.Y. TON TON S.Y. L.F. EACH C.Y. L.S.	1 9 45 60 253 77 5 111							
ITE	1 2 3 4 5 6 7 8 9	CLEARING VEGETATION REMOVAL OF GABIONS AND SOIL BAGS ROCK VANE, FURNISH AND INSTALL J-HOOK, FURNISH AND INSTALL STONE RIPRAP GRADATION RR4 COIR LOG BOULDERS FURNISHED EXCAVATION SANITARY PIPE REPAIR PIPE CONNECTION	L.S. C.Y. TON TON S.Y. L.F. EACH C.Y. L.S.	1 9 45 60 253 77 5 111 1							
ITEI	1 2 3 4 5 6 7 8 9	CLEARING VEGETATION REMOVAL OF GABIONS AND SOIL BAGS ROCK VANE, FURNISH AND INSTALL J-HOOK, FURNISH AND INSTALL STONE RIPRAP GRADATION RR4 COIR LOG BOULDERS FURNISHED EXCAVATION SANITARY PIPE REPAIR PIPE CONNECTION MOBILIZATION	L.S. C.Y. TON TON S.Y. L.F. EACH C.Y. L.S. L.S.	1 9 45 60 253 77 5 111 1							
ITEI	1 2 3 4 5 6 7 8 9 10 11	CLEARING VEGETATION REMOVAL OF GABIONS AND SOIL BAGS ROCK VANE, FURNISH AND INSTALL J-HOOK, FURNISH AND INSTALL STONE RIPRAP GRADATION RR4 COIR LOG BOULDERS FURNISHED EXCAVATION SANITARY PUPE REPAIR PIPE CONNECTION MOBILIZATION TEMP. RROSION AND SEDIMENT CONTROLS	L.S. C.Y. TON TON S.Y. L.F. EACH C.Y. L.S. L.S. L.S.	1 9 45 60 253 77 5 111 1 1							

**ENGINEER/SURVEYOR** 

2211 WEST BRADLEY AVENUE

CHAMPAIGN, E. 61821 PHONE 217-352-7408

FARMSWORTH GROUP / EMILY POYNTER JENKINS

#### **GENERAL NOTES (CONT.)**


- THE GENERAL CONTRACTOR IS RESPONSIBLE FOR CONSTRUCTION LAYOUT FOR THIS PROJECT, THE ENGINEER WILL PROVIDE THE CONTRACTOR WITH AN AUTOCAD V. 2020 MODEL DRAWING OF THE SITE IMPROVEMENTS SHOWN ON THESE PLANS FOR THEIR USE FOR CONSTRUCTION LAYOUT AND STAKING BY TOTAL STATION. ADEQUATE PRIMARY CONTROL EXISTS ON-SITE FOR THE CONTRACTOR TO
- 8. THE CONTRACTOR SHALL SUBMIT FOR REVIEW AND APPROVAL AN EROSION AND SEDIMENT CONTROL PLAN FOR MANAGING CONSTRUCTION IN THE STREAM. THE PLAN MUST BE APPROVED BY THE OWNER AND ENGINEER AND BHALL MINIMIZE DISCHARGE OF EXCESSIVELY TURBIO WATER.
- ALL DISTURBED AREAS ON THE NORTH AND WEST BANKS SHALL BE GRADED AND HYDRO-SEEDED WITH IDOT MIX NO. 48 UNLESS NOTED OTHERWISE, ALL DISTURBED AREAS ON THE SOUTH BANK SHALL BE RESTORED TO EXISTING LANDSCAPING, UNLESS NOTED
- STREET SWEEPING, STOCKPILING AND PLACEMENT WILL NOT BE PAID FOR SEPARATELY BUT SHALL BE CONSIDERED AS INCLUDED IN THE BID PRICE OF THE CONTRACT AND NO ADDITIONAL COMPENSATION WALL BE ALLOWED
- CONSTRUCTION ACCESS PLAN MUST BE PRESENTED TO CITY OF URBANA AT PRE-CONSTRUCTION MEETING AND APPROVED BY CITY
- 10. THE CONTRACTOR SHALL PROVIDE ALL TRAFFIC CONTROL SIGNAGE FOR PEDESTRIAN AND SIKE TRAFFIC FOR PATH AND/OR DIDEWALK CLOSURES. THE CONTRACTOR MUST SUBMIT A MAINTENANCE OF TRAFFIC PLAN FOR APPROVAL BY THE CITY PRIOR TO
- 11. ALL ELEVATIONS IN THE PLANS ARE BASED ON THE NORTH AMERICAN VERTICAL DATUM OF 1988 (NAVD 88)
- 12. IT IS THE CONTRACTOR'S RESPONSIBILITY TO ASCERTAIN EXISTING FIELD CONDITIONS BEFORE BIDDING ON THE PROJECT,

#### D. GENERAL EROSION AND SEDIMENT CONTROL NOTES

- UNLESS OTHERWISE INDICATED, ALL VEGETATIVE AND STRUCTURAL EROSION AND SEDIMENT CONTROL PRACTICES WILL BE CONSTRUCTED ACCORDING TO THE MINIMUM GUIDELINES & RECOMMENDATIONS IN THE ILLINOIS URBAN MANUAL. LATEST REVISION
- 2. A COPY OF THE APPROVED EROSION AND REDIMENT CONTROL PLANS SHALL BE MAINTAINED ON THE SITE AT ALL TIMES.
- SOIL DISTURBANCE SHALL BE CONDUCTED IN SUCH A MANNER AS TO MINIMIZE EROSION, SOIL STABILIZATION MEASURES SHALL CONSIDER THE TIME OF YEAR, SITE CONDITIONS AND THE USE OF TEMPORARY OR PERMANENT MEASURES,
- SOIL EROSION AND SEDIMENT CONTROL FEATURES SHALL BE CONSTRUCTED PRIOR TO THE COMMENCEMENT OF SOIL
- DISTURBED AREAS SHALL BE STABILIZED WITH PERMANENT MEASURES IMMEDIATELY FOLLOWING GROUND PREPARATION. STREAM BANKS SHOULD NOT REMAIN DISTURBED AND UNSTABILIZED OVERNIGHT OR SEFORE A RAIN EVENT.
- ALL TEMPORARY EROSION AND SEDIMENT CONTROL MEASURES SHALL BE REMOVED WITHIN 30 DAYS AFTER FINAL SITE STABILIZATION IS ACHIEVED, OR AFTER THE TEMPORARY MEASURES ARE NO LONGER NEEDED.
- ALL TEMPORARY AND REPMANENT EROSION CONTROL MEASURES MUST BE MAINTAINED AND REPAIRED AS NEEDED.
- A STABILIZED MAT OF AGGREGATE UNDERLAIN WITH FILTER CLOTH (STABILIZED CONSTRUCTION ENTRANCE) SHALL BE LOCATED AT ANY POINT WHERE TRAFFIC WILL BE ENTERING OR LEAVING DISTURBED DIRT AREAS TO OR FROM A PAVED AREA. ANY SECRIMENT OR SOIL REACHING A PAVED AREA SHALL BE REMOVED BY SCRAPING OR STREET CLEANING AS ACCUMULATION WARRANTS AND TRANSPORTED TO A CONTROLLED SEDIMENT DISPOSAL AREA
- IF DEWATERING SERVICES ARE USED, ADJOINING PROPERTIES AND DISCHARGE LOCATIONS SHALL BE PROTECTED FROM EROSION. DURING DEWATERING OPERATIONS, WATER WILL BE PUMPED INTO SEDIMENT BASINS OR SILT TRAPS, DEWATERING DIRECTLY INTO FIELD TILES OR STORMWATER STRUCTURES IS PROHIBITED
- 10. IT IS THE RESPONSIBILITY OF THE GENERAL CONTRACTOR TO INFORM ANY SUB-CONTRACTOR(S) WHO MAY PERFORM WORK ON THIS PROJECT OF THE REQUIREMENTS IN IMPLEMENTING AND MAINTAINING THESE EROSION CONTROL PLANS.
- 11. THE CONTRACTOR WILL ASSUME RESPONSIBILITY FOR MAINTENANCE OF ALL SOIL EROSION CONTROL DURING CONSTRUCTION.
- 12. THE CONTRACTOR SHALL CHECK ALL ESC MEASURES WEEKLY AND AFTER EACH RAINFALL, 0.5 INCHES OR GREATER IN A 24 HOUR PERIOD, OR EQUIVALENT SNOWFALL. ADDITIONALLY DURING WINTER MONTHS, ALL MEASURES SHOULD BE CHECKED BY THE CONTRACTOR AFTER EACH BIGNIFICANT SNOWMELT.
- 13. TEMPORARY OR PERMANENT STABILIZATION SHALL BE INITIATED IMMEDIATELY UPON COMPLETION OF DISTURBANCE OR IF THE WORK AREA IS TO BE LEFT UNDISTURBED FOR 14 DAYS OR MORE.
- 14. DURING WORK ON THE BANKS, WORK MUST BE TIMED TO TAKE PLACE DURING LOW OR NON-FLOW CONDITIONS.
- 15. IF DEWATERING IS NECESSARY, THE INLET OF THE HOSE SHALL BE PLACED IN A SUMP PIT AND THE OUTLET PLACED ON NON-ERODIBLE, ENERGY DISSIPATING SURFACE PRIOR TO REJOINING THE STREAM FLOW.
- 16. IF DEWATERING THE CONSTRUCTION AREA IS NECESSARY, THE CONTRACTOR SHALL FILTER ALL WATER BY USING FILTER BAGS, AN INLINE FILTER SUMP PIT OR APPROVED ALTERNATE MEASURE. WATER BIJDST HAVE SEDMENT REMOVED AT A MINIMUM TO THE BASELINE TURBICITY OF THE EXISTING, UNDISTURBED UPSTREAM WATERCOURSE BUFFOR SERIOR ALLOWED TO DISCHARGE TO THE
- 17. CRITICAL SIDE SLOPES MUST BE STABILIZED PRIOR TO BEING EXPOSED TO STREAM FLOW.
- 18. ALL PERMANENT SEEDING SHALL TAKE PLACE IMMEDIATELY POLLOWING FINAL GRADING OPERATIONS IN ANY COMPLETED AREA WITHIN THE CONSTRUCTION LIMITS
- CONSTRUCTION WASTE MATERIALS WILL BE BURIED ON SITE. ALL TRASH AND CONSTRUCTION DEBRIS WILL BE HAULED TO THE LOCAL MUNICIPAL DUMP AND DISPOSED OF IN ACCORDANCE WITH STATE AND LOCAL SOLID WASTE MANAGEMENT REGULATIONS.
- 20, TEMPORARY SECURITY FENCE SHALL CONSIST OF 6 FT, CHAIN LINK PANELS WITH SELF SUPPORTING BASE. PANELS SHALL BE SECURED TO ADJOINING PANELS, SHOP DRAWINGS REQUIRED, PLACEMENT DEPICTED IS APPROXIMATE. THE CONTRACTOR SHALL DEPLOY AS NEEDED TO MAINTAIN SITE SECURITY.

EXISTING L	EGEND (STANDARD LEGEN	- NOT ALL ITEMS DEPICTED O	N PLANS)
•	SET MON MOD WITH ALLAWARIN CAP STAMPED		STORM SENER
	T BULLACE LEPHOODE 15"		SAMETARY MEMOR
-81	MON ROD (EDETHING)	w	MATER LINE
			GAS LINE
•	BENEALOR	er	CHEMENO COMMENCATION LINE
Ó	STORY MUNICLE	r	UNDERGROUND COMMENCATION LA
	STORM MEET		CHENEAU ELECTRIC LINE
A	CLEWOUT		INDEPENDING BLECTIC LINE
0	SHIFTIRY MAININE	au	CHENEAD UNLITY LINE
,0,	FINE HYDISAIT	<del></del>	DITCH PLOTE NE
<b>(2)</b>	BATER METER		BOUNDARY OF SUPPLEY
	MATER INCLIE		ADJACENT LOT LINE
•	<b>阿里尔 阿红</b>		LOT LINE
0	OUR WILLEASTERLATOR		EASDIDIT LINE
<b>©</b>	OLS METER		MINT-OF-MIT LINE
<b>(D)</b>	BACIPIC METER		FEREE
ø	UNLITY POLE	7777	BLALDWO .
-	6/7 BE	814.30	SPOT ELEVATION
0	MIDOD POST	(1707)	MECOND DATA
ğ-	MATTIC LIGHT	205,48"	MEARINED DATA
-	SIGN	- 15	ENERGNEEN THEE / SIZE
972	MING LINET	7,	DECEMBES THE / SEE
	DOMESPOUT	12	57.5P
O <sub>ARR</sub>	MARRON	ō	SAMP MAN
1441	CLOWESLAGE POLE		
			ROOK / WOULDER





#### A. INSPECTION AND MAINTENANCE SCHEDULE

- SOIL EROSION AND SEDIMENT CONTROLS SHALL BE MAINTAINED BY THE CONTRACTOR AT LEAST ONCE EVERY SEVEN CALENDAR DAYS AND/OR WITHIN 24-HOURS OF THE END OF A STORM EVENT THAT IS 0.5-INCHES OR GREATER OR EQUIVALENT BNOWFALL CONTRACTOR SHALL PERFORM VISUAL BNSPECTIONS CONTINUOUSLY FOR DEWATERING/ON-PERSIONS/STYPASS AND AT LEAST DALF. WHEN WORKING IN AND NEAR THE STREAM.
- THE CONTRACTOR SHALL NOT TRACK OR SPILL DIRT CLUMPS ONTO ADJACENT PAVEMENT. AT A MINIMUM, THE CONTRACTOR SHALL PERFORMS TREET AND/OR HAND SWEEPING AT THE END OF EACH OAY'S OPERATION. ADDITIONAL STREET CLEANING SHALL BE DOME AS NECESSARY.
- STOCKPILES OF MATERIALS SHALL BE OUTSIDE OF FLOOD PRONE AREAS AND ADJACENT TRIBUTARY AREAS, ALL DISTURBED GRASS AREAS SHALL BE STABILIZED WITH TEMPORARY EROSION AND SEDIMENT CONTROL MEASURES AND PERMANENTLY STABILIZED UPON COMPLETION OF THE PROJECT



2211 WEST BRADLEY AVENUE 217) 352-7408 / info@f-w.

District	1	
	DATE	DESCRIPTION
1	03/23/23	RE-DESIGN FOR ADDITIONAL SCOPE OF WORK AND RE-BID
2	04/08/23	REMOVE SANITARY STABLIZATIO

CONSTRUCTION SET

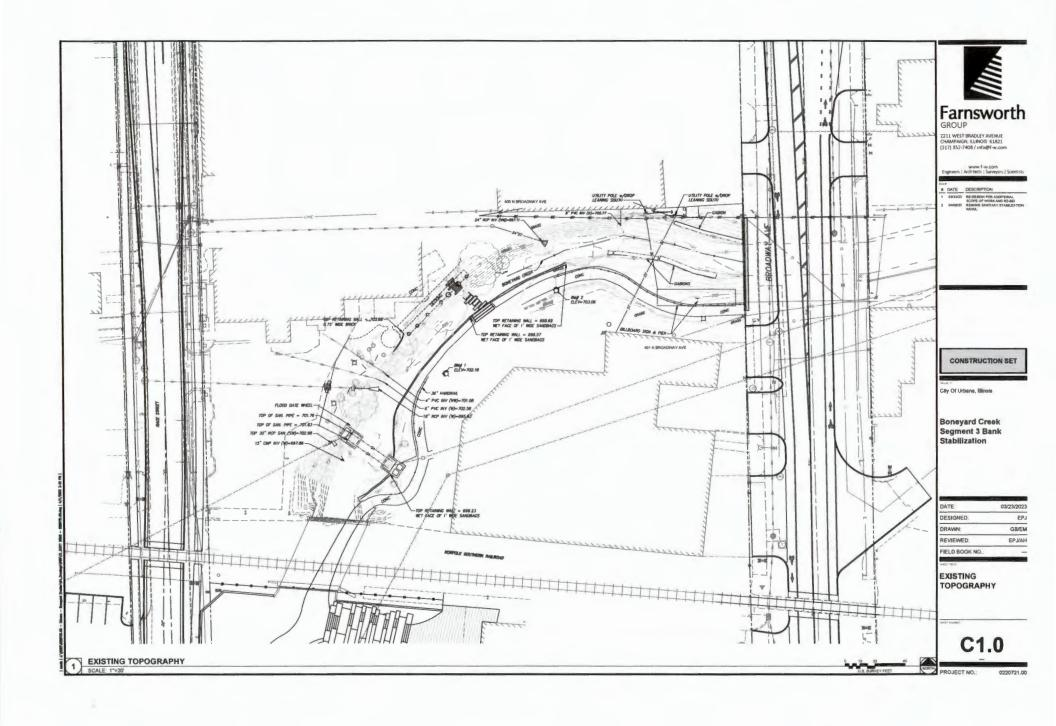
City Of Urbana, Illinois

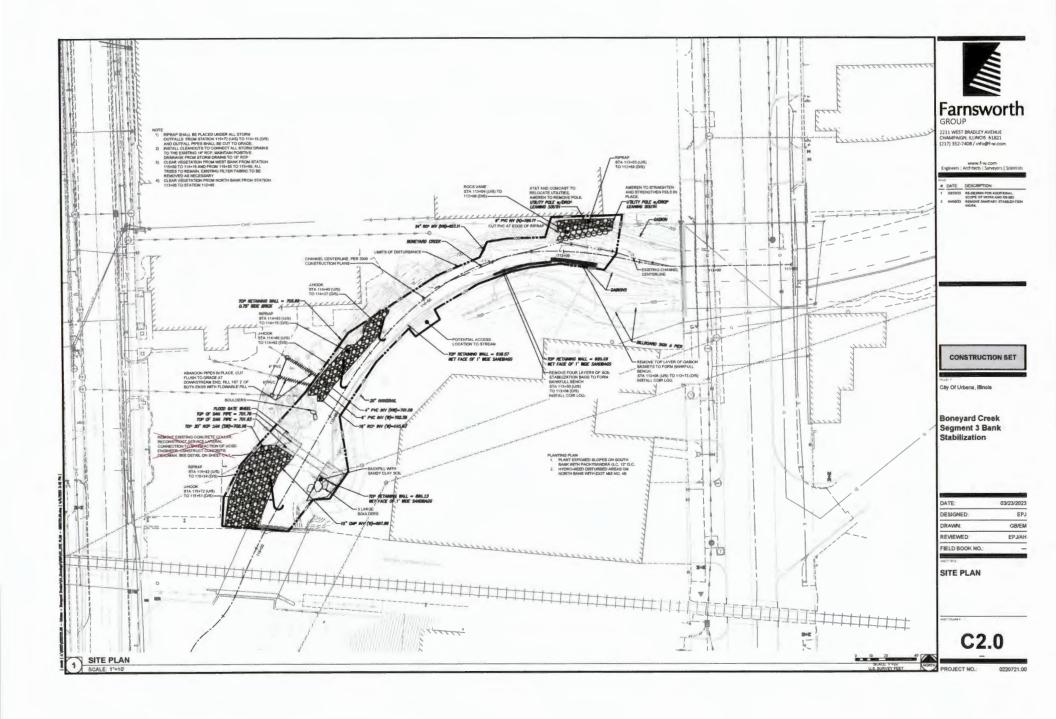
**Boneyard Creek** Segment 3 Bank Stabilization

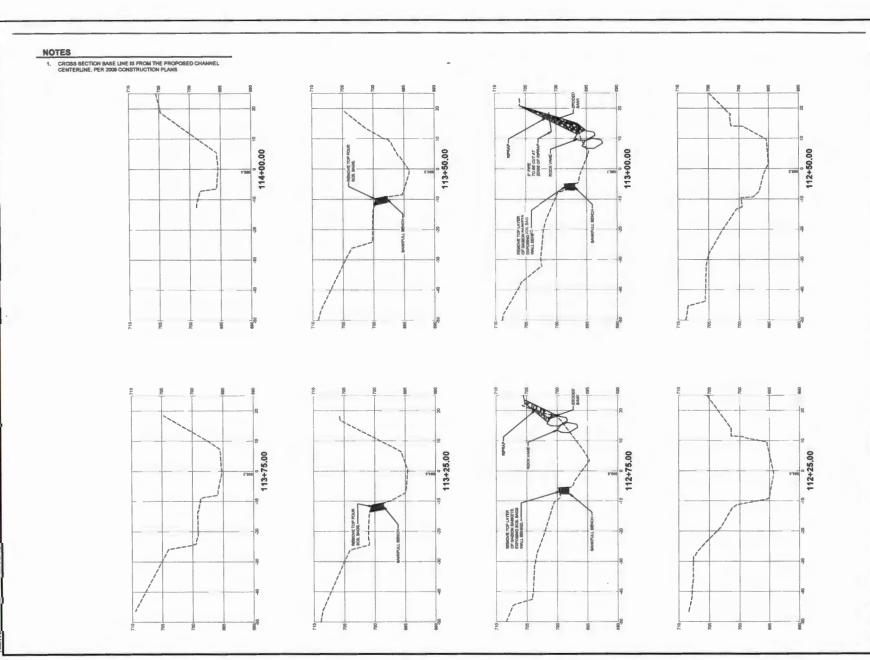
DATE:	03/23/2023
DESIGNED:	EPJ
DRAWN:	GB/EM
REVIEWED:	EPJ/AH
FIELD BOOK NO	_

GENERAL NOTES AND LEGENDS

PROJECT NO.









2:211 WEST BRADLEY AVENUE CHAMPAIGN, ILLINOIS 61821 [2:17] 352-7408 / Info@4-w.com

Engineers | Architects | Surveyors | Scientists

DATE DISSCRIPTION

8023033 RE-CISSION FOR ADDITIONAL
800702 OF WORK AND 93-8D

9498029 BANSTARY \$1468.EXATION
WORK.

VERTICAL BCALE 1"+10"
U.S. SURVEY FEET

HORIZONTAL SCALE 1"-10" U.S. SURVEY PEET

CONSTRUCTION SET

City Of Urbane, Illinois

eloneyard Creek slegment 3 Eank Stabilization

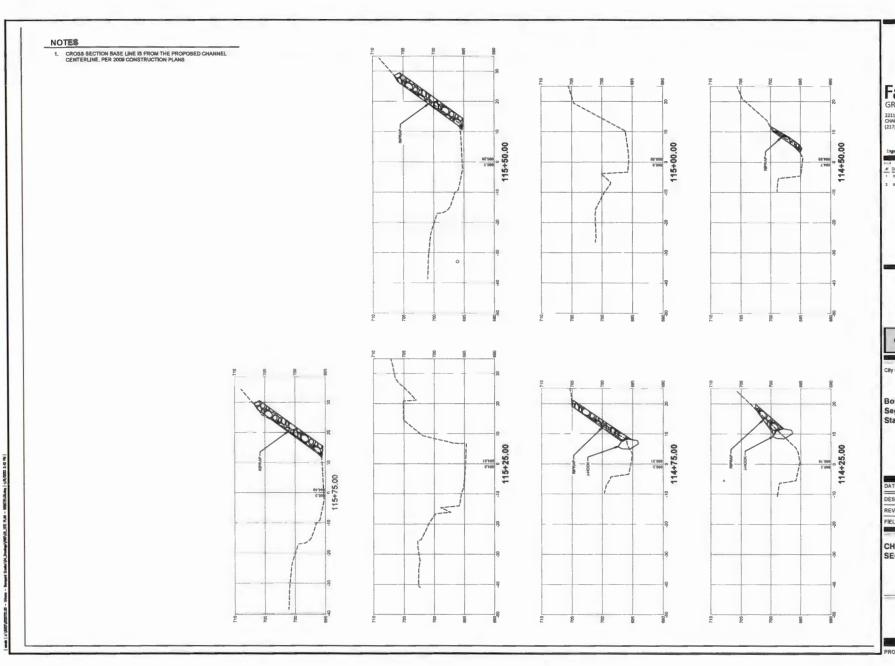
DATE	03/23/2023
DESIGN/DRAWN	EPJ/GB
REVIEWED:	EPJ/AH
FIELD BOOK NO.:	-

CHANNEL CROSS SECTIONS

C3.0

PROJECT NO .:

0220721.00



2211 WEST BRADLEY AVENUE CHAMPAIGN, ILLINOIS 61821 (217) 352-7408 / info@F-w.com

Engineers Architects Surveyors | Scientists

# DATE DESCRIPTION

1 03/23/23 RE-DESIGN FOR ADDITIONAL SCOPE OF WORK AND RE-BID REMOVE SWITTARY STABILIZATION WORK.

CONSTRUCTION SET

City Of Urbens, Illinois

Boneyard Creek Segment 3 Bank Stabilization

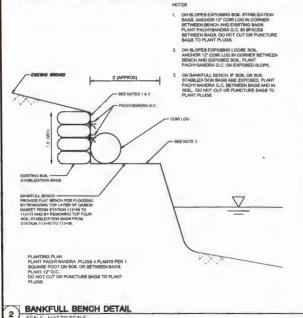
03/23/2023 DESIGN/DRAWN REVIEWED: EPJ/AH

FIELD BOOK NO.

CHANNEL CROSS SECTIONS

C3.1

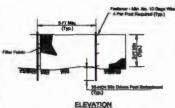
PROJECT NO.:



#### NOTES

- TEMPORARY BILT FENCE BHALL BE INSTALLED PRIOR TO ANY GRADING WORK IN THE AREA TO BE PROTECTED. FENCE SHALL BE MANTANED THE AREA TO BE THORSE OF THE CONSTRUCTION PERSON AND REMOVED IN CONJUNCTION WITH THE FINAL GRADING AND BITE STABILIZATION.
- FILTER FABRIC SHALL MEET THE REQUIREMENTS OF MATERIAL SPECIFICATION 1080.02 GEOTEXTILE FABRIC.
- FENCE POSTS SHALL BE EITHER STANDARD STEEL POST OR WOOD POST WITH A MINIMUM CROSS-SECTIONAL AREA OF 3 SOLIARE PICHES.
- WHEN SPLICES ARE NECESSARY MAKE SPLICE AT WHEN PRUCES ARE NECESSARY MAKE SPUCE AT POST ACCORDING TO SPILLED EVAL. PLACE THE END POST OF THE SECOND FENCE MISICE. THE END POST OF THE SECOND FENCE MISICE THE END POST OF THE PRIST FENCE. ROTHE SOTH POSTS TOGETHER AT LEAST 180 DEGNEES TO GREATE A TIGHT SEAL WITH THE PARKIN CHAPT HE PARKIN CHAPT HE

- 1. INSPECT ON A DAILY BASIS OR AS NECESSARY
- 2. REPAIR ANY DAMAGE IMMEDIATELY.
- REMOVE SEDIMENT WHEN THE LEVEL OF DEPOSITION REACHES ONE-HALF THE HEIGHT OF THE SILT FENCE.
- REPLACE GEOTEXTILE FABRIC THAT HAS DETERIORATED DUE TO ULTRAVIOLET BREAKDOWN.
- REMOVE BILT PENCE ONCE IT HAS SERVED ITS USEFUL PURPOSE, BUT NOT BEFORE THE UPSLOPE AREA HAS BEEN PERMANENTLY STABILIZED.







S-FT MIN. BOULDER TO BOULDER CONTACT ON ALL SIDES NO GAPS BETWEEN BOULDERS 2" LOWER HEADER OF CHANNEL

HEFY BUTTO BAN



2211 WEST BRADLEY AVENUE CHAMPAIGN, ILLINOIS 61821 (217) 352-7408 / info@M-w.com

www.f-w.com Engineers Architects Surveyors | Scientists

DATE DESCRIPTION

9973/73 RE-DESIGN FOR ADDITIONAL SCOPE OF WORK AND RE-BID 0408/73 REMOVE SANITARY STABILIZA

CONSTRUCTION SET

City Of Urbane, Illinois

**Bonevard Creek** Segment 3 Bank Stabilization

DATE 03/23/2023 DESIGNED: EPJ DRAWN GB/EM REVIEWED **EPJ/AH** 

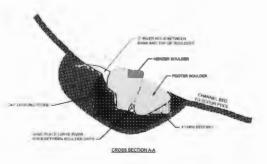
FIELD BOOK NO .: SITE DETAILS

C4.0

PROJECT NO .:

3 SILT FENCE DETAIL

IAND PLANE LARGE RIVER HOLK



PROFILE B-8

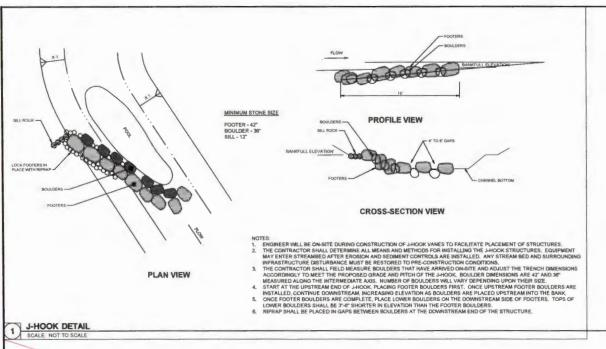
**ROCK VANE DETAIL** SCALE NOT TO SCALE

NOTES FOR ROCK VANE STRUCTURE

RELD MEABURE BOULDERS THAT HAVE ARRIVED OH-BITE AND ADJUST THE TRENCH DIMEDISIONS ACCIDENCY TO MEET THE PROPOSED GRAZE AND PTCH OF THE BOCK VAME. BOULDER DIMEDISION OF ACT TO MEASURED, ALONS INTERMEDIATE AND, NUMBER OF BOULDERS WALL VARY DEPENDING UPON THEM BOOK.

PLAN VIEW

- CONTRACTOR MAY PERFORM THE WORK IN THE MANNER THEY BEE FIT, BY WORKING BY THE WET, BANDBACGING THE ROOK VANE AREA, OR PLINFING THE STREAM AROUND THE WORK SITE.
- ANY STREAM BED AND BURROUNDING INFRASTRUCTURE DISTURBANCE MUST BE RESTORED TO PRE-CONSTRUCTION CONDITIONS.
- 4. EXCAVATE TRENCH WIDE ENOUGH FOR ALL COURSES OF FOOTER AND HEADER BOULDERS. OVER-EXCAVATE TO PROVIDE A SINCH MININ COURSE OF RIVER ROCKMODEBATE BECOMING UNDER FOOTER BOULDERS TO ALLOW FOR GRADE ADJUSTMENT OF THE FOOTER BOULDERS AND TO DETER BETTLING.
- TART AT UPSTREAM BIND OF ROCK VAME. PLACED FOR THE ROTTON;
  BOLLDER RIVER AT SAME GOALS. ONE PLACED FOR THE ROLLDER AND COMPLETE.
  BOLLDER RIVER AT SAME GOALS. ONE PLACED FOR SAME COMPLETE.
  BOLLDER RIVER AT SAME RIVER AT ROCK VAME RICKEASES IN
  ELEVATION AT IT EXTREME FROM THE UPSTREAM BOY FROM CHECK WAS BIT OF THE
- CONTINUE INSTALLING RIVER ROCKINGGREGATE MIX AS A LEVELING STONE LINGER BOLLDERS AND AS A CHOICE STONE BEHIND BOLLDERS, EXTENDING TO THE TOP OF BOLLDERS AND EXTENDING USE TREASE AND THE STREAM OF THE SOULDERS ROCKIES TREASED AND THE STREAM BANK), HAND PLACE LARGE RIVER ROCK BETWEEN BOLLDERS TO PLIL GAPE.





2211 WEST BRADLEY AVENUE CHAMPAIGN, ILLINOIS 61821 (217) 352-7408 / info@f-w.com

www.f-w.com Engineers | Architects | Surveyors | Scientists

# DATE DESCRIPTION

CONSTRUCTION SET

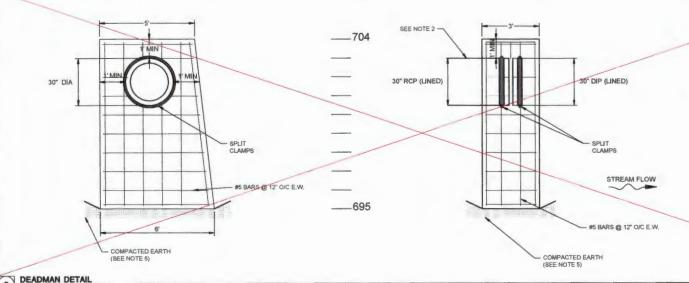
City Of Urbana, Illinois

**Boneyard Creek** Segment 3 Bank Stabilization

03/23/2023 DESIGNED EPJ GB/EM REVIEWED: EP,J/AH FIELD BOOK NO.

SITE DETAILS

PROJECT NO.



NOTES

CONTRACTOR IS TO SUBPORT AND PROTECT THE EXISTING SEWER PIPE OURING EXCAVATION AND FABRICATION OF DEADMAN SEWER WILL BE LIVE OURING CONSTRUCTION. BYPASS PUMPING IS NOT PART OF THE PROJECT.

RECONSTRUCT SERVILE LATERAL CONNECTION TO SATISFACTION OF UCSD

INBTALL METAL BPLIT CLAMPS ON EXISTING PIPE TO PROVIDE A BONDING BURFACE FOR POURED CONCRETE DEADMAN.

4. CONCRETE SHALL BE CLASS SI PER IDOT STANDARD SPECIFICATIONS

5. FOUNDATION EXCAVATION BHALL BE MONITORED BY A GEOTECHNICAL ENGINEER AT THE CONTRACTORS COST, TO COMPRISE THE BUILDRUIC OF THE FOUNDATIONS GOLD, SHOULD THE N BIT SOUS, SFAIL TO WEET 2000 PSF BEARMS PRESSURE, REMEDIAL MEMBERS SHALL BE TAKEN AND CONTRIBUTE WITH THE COSTCOMPCONDATION WITH THE COSTCOMPCONDATION.



City of Urb	ana, IL																	
Boneyard Creek Segment 3 Bank Stabilization - 0220721.00  LETTING: Friday, April 14, 2023 2:00 p.m. CST  FARNSWORTH GROUP, INC. 2709 McGraw Drive Bloomington, IL 61704		Ві	Bidder #1: Duce Construction Company			Bidder #2: Cross Construction, Inc.			Bidder #3:SNC Construction					Engineer's Estimate				
Quantity		Item Description		Unit Price Total			Unit Price Total			Unit Price Total				Unit Price			Total	
1	LS	Clearing Vegetation	\$	55,000.00	\$	55,000.00	\$	9,350.00	\$	9,350.00	\$	10,608.00	\$	10,608.00	\$	30,000.00	\$	30,000.00
9	CY	REM Gabions, Soil Bag	\$	1,104.00	\$	9,936.00	\$	935.00	\$	8,415.00	\$	589.33	\$	5,303.97	\$	1,000.00	\$	9,000.00
45	TON	Rock Vane, Furn. & Instal	\$	1,490.00	\$	67,050.00	\$	660.00	\$	29,700.00	\$	514.85	\$	23,168.25	\$	2,000.00	\$	90,000.00
60	TON	J-Hook, Furnish & Instal	\$	1,650.00	\$	99,000.00	\$	1,650.00	\$	99,000.00	\$	703.35	\$	42,201.00	\$	1,500.00	\$	90,000.00
253	SY	RipRap, RR4	\$	420.00	\$	106,260.00	\$	104.50	\$	26,438.50	\$	270.29	\$	68,383.37	\$	400.00	\$	101,200.00
77	LF	Coir Log	\$	117.00	\$	9,009.00	\$	55.00	\$	4,235.00	\$	48.47	\$	3,732.19	\$	100.00	\$	7,700.00
5	EACH	Boulders	\$	1,600.00	\$	8,000.00	\$	3,850.00	\$	19,250.00	\$	2,299.92	\$	11,499.60	\$	800.00	\$	4,000.00
111	C.Y.	Furnished Excavation	\$	85.00	\$	9,435.00	\$	165.00	\$	18,315.00	\$	297.30	\$	33,000.30	\$	50.00	\$	5,550.00
1	L.S.	Sanitary Pipe Repair			\$				\$				\$				\$	
1	L.S.	Pipe Connection	\$	7,000.00	\$	7,000.00	\$	21,450.00	\$	21,450.00	\$	7,104.00	\$	7,104.00	\$	3,000.00	\$	3,000.00
1	LS	Mobilization	\$	140,000.00	\$	140,000.00	\$	16,500.00	\$	16,500.00	\$	21,600.00	\$	21,600.00	\$	65,000.00	\$	65,000.00
1	LS	Tem Erosion Controls	\$	7,000.00	\$	7,000.00	\$	8,250.00	\$	8,250.00	\$	13,800.00	\$	13,800.00	\$	10,000.00	\$	10,000.00
0.2	ACRE	Seeding	\$	30,000.00	\$	6,000.00	\$	35,200,00	\$	7,040.00	\$	40,020.00	\$	8,004.00	\$	50,000.00	\$	10,000.00
500	Each	Perennials: Pachysandr	\$	17.00	\$	8,500.00	\$	16.50	\$	8,250.00	\$	16.00	\$	8,000.00	\$	15.00	\$	7,500.00
1	LS	Construction Layout	\$	6,500.00	\$	6,500.00	\$	15,400.00	\$	15,400.00	\$	1,800.00	\$	1,800.00	\$	5,000.00	\$	5,000.00
		TOTAL BASE	BID =		\$	538,690.00			\$	291,593.50			\$	258,204.68			\$	437,950.00

Owners: City of Urbana (CITY)

Urbana-Champaign Sanitary District (UCSD)

Project: Boneyard Creek Segment 3 Bank Stabilization

Section: 22-00643-00-BR

Letting Date: 4/14/2023

TEM NO.	ITEM	UNIT	PI	LAN QUANT	TY	UNIT PRICE			TOTAL COST							
			CITY	UCSD	TOTAL	1			CITY		UCSD		TOTAL			
1	CLEARING VEGETATION	L SUM	1	0	1	\$	10,608.00	\$	10,608.00	\$	-	\$	10,608.00			
2	REMOVAL OF GABIONS AND SOIL BAGS	CU YD	9	0	9	\$	589.33	\$	5,303.97	\$	-	\$	5,303.97			
3	ROCK VANE, FURNISH AND INSTALL	TON	45	0	45	\$	514.85	\$	23,168.25	\$	-	\$	23,168.25			
4	J-HOOK, FURNISH AND INSTALL	TON	40	20	60	\$	703.35	\$	28,134.00	\$	14,067.00	\$	42,201.00			
5	STONE RIPRAP GRADATION RR4	SQ YD	173	80	253	\$	270.29	\$	46,760.17	\$	21,623.20	\$	68,383.3			
6	COIR LOG	FOOT	77	0	77	\$	48.47	\$	3,732.19	\$		\$	3,732.19			
7	BOULDERS	EACH	2	3	5	\$	2,299.92	\$	4,599.84	\$	6,899.76	\$	11,499.60			
8	FURNISHED EXCAVATION	CU YD	0	111	111	\$	297.30	\$	-	\$	33,000.30	\$	33,000.30			
9	SANITARY PIPE REPAIR	LSUM	0	1	1											
10	PIPE CONNECTION	LSUM	1	0	1	\$	7,104.00	\$	7,104.00	\$	-	\$	7,104.00			
11	MOBILIZATION	L SUM	0.67	0.33	1	\$	21,600.00	\$	14,472.00	\$	7,128.00	\$	21,600.00			
12	TEMPORARY EROSION AND SEDIMENT CONTROLS	LSUM	0.5	0.5	1	\$	13,800.00	\$	6,900.00	\$	6,900.00	\$	13,800.00			
13	SEEDING	ACRE	0.2	0	0.2	\$	40,020.00	\$	8,004.00	\$	-	\$	8,004.00			
14	PERENNIALS: PACHYSANDRA TER.	EACH	500	0	500	\$	16.00	\$	8,000.00	\$	-	\$	8,000.0			
15	CONSTRUCTION LAYOUT	LSUM	0.5	0.5	1	\$	1,800.00	\$	900.00	\$	900.00	\$	1,800.0			

TOTAL	\$ 167,686.42	\$ 90,518.26	\$ 258,204.68

#### NOTES:

Pay item 9 "Sanitary Pipe Repair" was removed with Addendum 01.