DEPARTMENT OF COMMUNITY DEVELOPMENT SERVICES



Planning Division

memorandum

TO: Mayor Diane Wolfe Marlin and City Council Members

FROM: John A. Schneider, MPA, Director, Community Development Services Department

Kevin Garcia, AICP, Planner II

DATE: February 22, 2019

SUBJECT: An Ordinance Amending the Urbana Zoning Map (Rezoning 802, 804, 806, and

808 Clark Street from R-4 to B-3; and 810, 812, 814, and 816 Clark Street, and 408

North Lincoln Avenue, from B-2 to B-3 / Plan Case No. 2361-M-18)

An Ordinance Approving a Special Use Permit (802, 804, 806, 808, 810, 812, 814, and 816 Clark Street, 406, 406 ½, and 408 North Lincoln Avenue / Rael Development

Corporation – Plan Case 2362-SU-18)

Supplemental Memorandum

This is a supplemental memo regarding Rael Development Corporation's requests for a Special Use Permit and to rezone parcels on the southeast corner of Lincoln Avenue and University Avenue. In response to concerns expressed at the Plan Commission hearing regarding the proposed building's height adjacent to Clark Street, the applicant has submitted revised site plans that set the building farther back from the street (see Exhibit X).

The newly proposed building differs from the previous proposal (Exhibit E) in the following ways:

- Most importantly, the majority of the building along Clark Street has been set back 65 feet from the property line. This will make the building appear less tall and less massive than in the earlier proposal, in which the building was much closer to Clark Street. The building would be around 300 feet away from the nearest homes in the West Main Street Historic District.
- The new building would be around 8,000 square feet smaller (four percent).
- The total number of units would be reduced slightly, from 210 to 201 total units, and the unit mix differ as follows:

Unit Type	Original Site Plan (Ex. E)	New Site Plan (Ex. X)
Hotel	40	31
Studio	36	52
1 BR	60	56
2 BR	50	38
4 BR	24	24
Total Units	210	201

The building's architectural design will not change with the new proposal. The building will look the same as it does in Exhibit E, except that the eastern portion of the building along Clark Street will be set farther back. The look of the building from Lincoln Avenue and from the intersection of Lincoln Avenue and University Avenue will be identical to first rendering in Exhibit E.

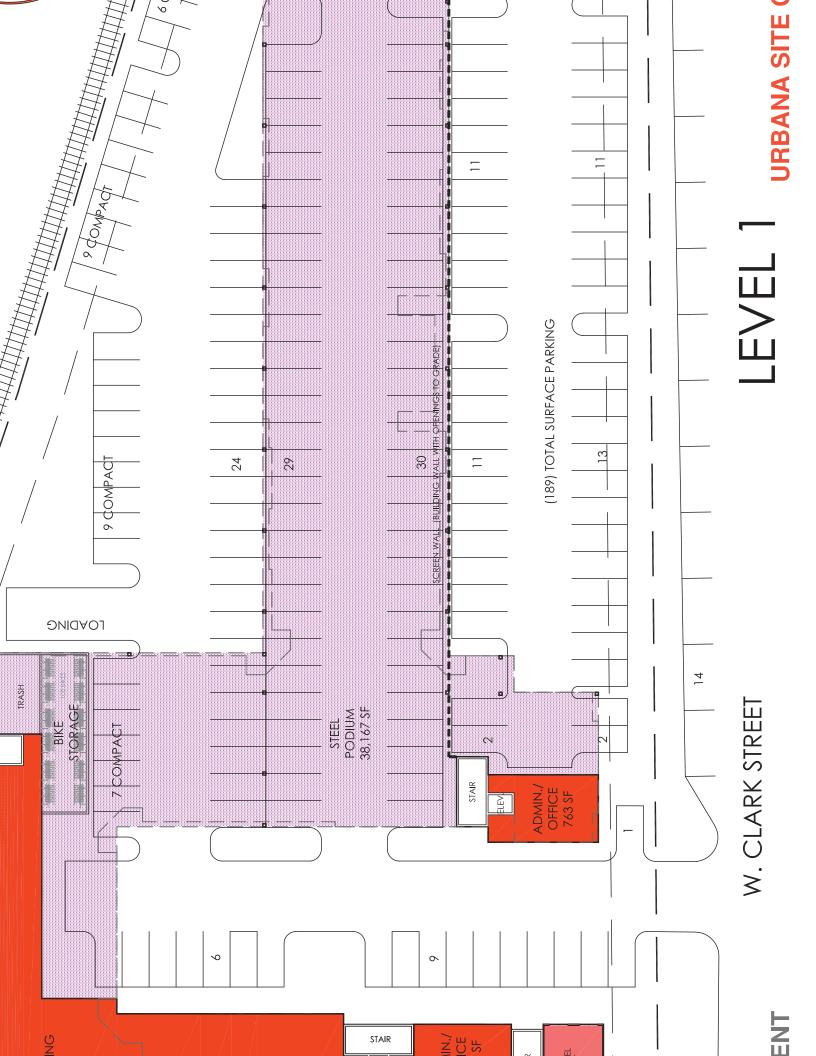
Attachments: Exhibit X: Updated Site Plans

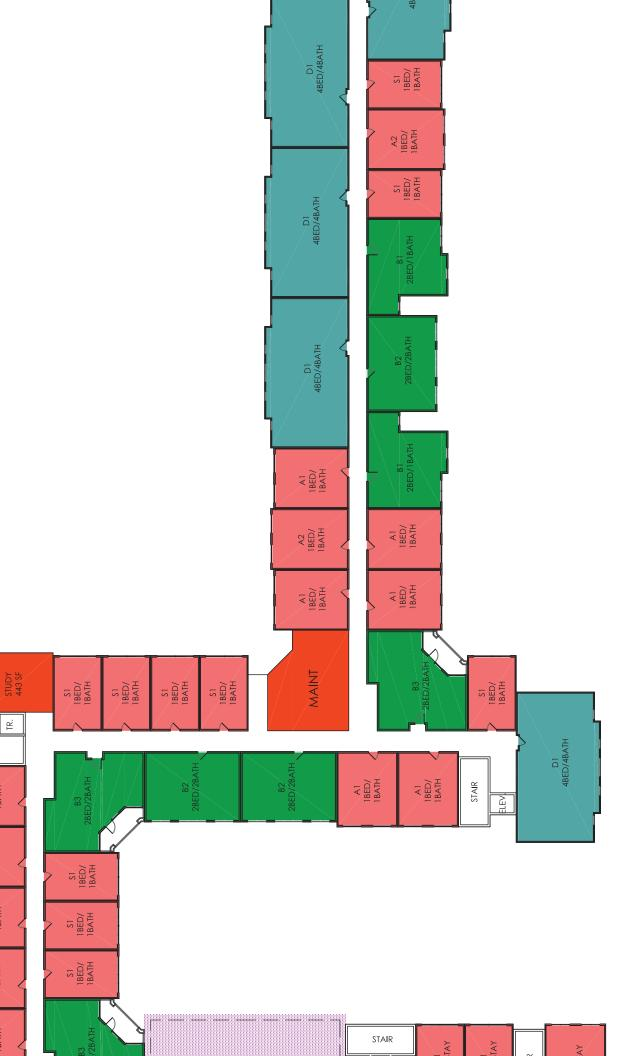
CC: Graeme Rael, Rael Development Corporation



												5 2																																
	IVL 5	13	uħ.	100	1	9	2	4	1	4	9	2 2																																
	LVL 4	13	un	100	erit	9	2	4	Ţ	4	9	8 R																																
	LVL 3	13	un.	100	1	9	3	4	1	4	9	S R																																
	171.2	13	un.	00	1	9	3	8	1		9	\$ K																																
	LVL 1		œ									100 ESS																																
	NORTH											GEDS																																
	Total Net HSF	21,008	9,292	16,128	2,016	12,576	5,944	11,205	2,988	13,080	32,592		126,829	631	403	MINIT RAIN	25.87%	27.86%	15,42%	18,91%	11.94%	100.00%		u i	un un					_		L.	,	th 2			5 1	. u	100	7 97				
	# of Beds	25	23	35	4	24	16	30	30	30	96		315		P	la Post	16.51%	17.78%	11,11%	24.13%	30,48%	300.001		112,533	15,225	142.055	174,296	0.00	34,859	35,206		38,167	0.00	10,550	DEG.	T T T T T T T T T T T T T T T T T T T	1000	1831	L, Batto	18.226	193	197	193	108

SP. PER UNIT





EVEL 2





EVEL 3-5



												5 2																																
	IVL 5	13	uħ.	100	1	9	2	4	1	4	9	2 2																																
	LVL 4	13	un	100	erit	9	2	4	Ţ.	4	9	8 R																																
	LVL 3	13	un.	100	1	9	3	4	1	4	9	S R																																
	171.2	13	un.	00	1	9	3	8	1		9	\$ K																																
	LVL 1		œ									100 ESS																																
	NORTH											GEDS																																
	Total Net HSF	21,008	9,292	16,128	2,016	12,576	5,944	11,205	2,988	13,080	32,592		126,829	631	403	MINIT RAIN	25.87%	27.86%	15,42%	18,91%	11.94%	100.00%		u i	un un					_		L.	,	th 2			5 1	. u	100	7 97				
	# of Beds	25	23	35	4	24	16	30	30	30	96		315		P	la Post	16.51%	17.78%	11,11%	24.13%	30,48%	300.001		112,533	15,225	142.055	174,296	0.00	34,859	35,206		38,167	0.00	10,550	DEG.	T T T T T T T T T T T T T T T T T T T	1000	1831	L, Batto	18.226	193	197	193	108

SP. PER UNIT





EVEL 2



EVEL 3-5



