# ŮĽŘÁŇÁ ŮŘBÁŇÁ

#### DEPARTMENT OF COMMUNITY DEVELOPMENT SERVICES

Planning Division

#### memorandum

**TO:** Mayor Diane W. Marlin

**FROM:** John A. Schneider, MPA, Community Development Manager

**DATE:** August 17, 2017

**SUBJECT:** An Ordinance Approving An Annexation Agreement (801 North Smith

Road/David Borchers)

An Ordinance Annexing Certain Territory To the City of Urbana (801 North Smith

Road/David Borchers)

# Introduction and Background

This memorandum is a supplement to the information presented to the Urbana City Council Committee of the Whole on August 14, 2017. Attached is an Annexation Agreement draft with minor changes in use restrictions, screening requirements, and building setbacks as follows:

- 1) The use of "Lumber Yard" has been added to the list of restricted uses in Section 3.B.
- 2) The August 14, 2017, draft provided for screening to be one row of one evergreen tree and three shrubs for every 30 feet of frontage. Section 4.B(4) has been revised to state that the screening requirement shall now consist of two rows of alternating evergreen trees with a distance of 30 feet between each tree along the southern and eastern boundaries of the property in addition to Urbana Zoning Ordinance requirements.
- 3) Also added was a building setback requirement of 25 feet from the eastern and southern boundaries of the property in Section 4.B(6).

Attached are revised draft copies of the Ordinances for the Annexation Agreement and Annexation Petition that include the changes above. In addition, minor changes were made in formatting of the Ordinance documents.

# **Options**

Regarding the Ordinance Approving an Annexation Agreement, the City Council has the following options:

- a. **Approve** the ordinance with a vote of two-thirds approval; or
- b. **Approve** the ordinance, **subject to recommended changes** to the Annexation Agreement (note that the property owner would have to agree to any recommend changes) with a vote of two-thirds approval; or
- c. **Deny** the ordinance.

Regarding the Ordinance Annexing Certain Territory, the City Council has the following options:

- a. **Approve** the ordinance; or
- b. **Deny** the ordinance.

#### Recommendation

The Urbana Plan Commission opened the public hearing on July 6, 2017, heard testimony at the July 20, 2017, meeting, and voted with three ayes and four nays at their August 10, 2017, meeting to not forward a recommendation of approval to the City Council. The Plan Commission recommendation was for the Urbana City Council to defeat the proposed rezoning in the Annexation Agreement. The City Council opened a public hearing on the case at their August 7, 2017, meeting. The Urbana City Council Committee of the Whole heard the case at their August 14, 2017, meeting and voted with six ayes and zero nays to forward the case to the City Council with a recommendation of approval.

Based on the evidence presented to date, staff recommends that the City Council **APPROVE** the proposed annexation agreement and the annexation petition as presented.

Prepared by: Christopher Marx, AICP Planner I

cc: David Borchers

Attachments: -

- Ordinance Approving an Annexation Agreement
- Draft Annexation Agreement with Exhibits
- Ordinance Annexing Certain Territory to the City of Urbana
- Annexation Plat

#### ORDINANCE NO. 2017-08-038

#### AN ORDINANCE APPROVING AN ANNEXATION AGREEMENT

(801 North Smith Road / David Borchers)

**WHEREAS**, an annexation agreement between the City of Urbana, Illinois, and David Borchers has been submitted for the Urbana City Council's consideration; and

**WHEREAS**, said agreement governs tracts totaling approximately 11.47 acres located at 801 North Smith Road, Urbana, Illinois, and said tracts are legally described as follows:

A part of the Southwest Quarter of Section 10, Township 19 North, Range 9 East of the Third Principal Meridian, Champaign County, Illinois being more particularly described as follows:

The West 6 acres of Lot 1 of a Subdivision of the West Half of the Southwest Quarter of Section 10, Township 19 North, Range 9 East of the Third Principal Meridian, according to the division of the Estate of Jacob Smith, deceased, as shown by Plat in Circuit Court Record "D" at Page 223, Records of Champaign County, Illinois;

and

Commencing at the Quarter comer to Sections 9 and 10 Township 19 North, Range 9 East of the Third Principal Meridian; thence South 330.25 feet to the Northwest corner of Lot 4 of a Subdivision of the West Half of the Southwest Quarter of Section 10, Township 19 North, Range 9 East of the Third Principal Meridian, according to the division of the Estate of Jacob Smith, deceased, as shown by Plat in Circuit Court Record "D" at Page 224, for a point of beginning; thence East along the North line of Lots 4 and 3 of said Subdivision, 880. 74 feet to the Northeast comer of said Lot 3; thence South along the East line of said Lot 3, 270.68 feet; thence West parallel with the North line of said Lots 3 and 4, 880.96 feet to the West line of said Lot 4, thence North along the West line of said Lot 4, 270.68 feet to the point of beginning, of Champaign County, Illinois.

#### Except

That portion of the Smith Road Right-of-Way lying within the above described tracts, containing 13,426.659 S.F. (0.308 acres), more or less.

Said tracts containing 11.162 acres, more or less and being commonly known as 801 North Smith Road, and having a Permanent Identification Number of 30-21-10-301-001 all being situated in Urbana Township, Champaign County, Illinois.

Together with the following described adjacent public Right-of-Way, which is by operation of the law, automatically annexed with the adoption of an annexation ordinance pertaining to this tract:

That portion of Smith Road Right-of-Way, not previously annexed into the City of Urbana, lying adjacent to the herein annexed tract, being sixty-six feet (66') in width and encompassing 35,305.380 S.F. (0.811 acres), more or less.; and

**WHEREAS**, on June 19, 2017, the City Clerk duly published Notice in *The News-Gazette*, a newspaper having general circulation in the City of Urbana, Illinois, that a public hearing would be held before the Urbana City Council on the matter of the proposed annexation agreement on August 7, 2017; and

**WHEREAS**, on July 26, 2017, the City Clerk also mailed notice of the public hearing to each of the Trustees of the Edge-Scott Fire Protection District, each Board of Urbana Township Trustee, and the Urbana Township Clerk, Supervisor, and Commissioner of Highways; and

**WHEREAS**, on July 6 and 20, and August 10, 2017, after due and proper notice, the Urbana Plan Commission held a public hearing to consider the proposed annexation agreement in Case No. 2017-A-02; and

**WHEREAS**, the Urbana Plan Commission voted 3 ayes and 4 nays to forward a recommendation of defeat to the Urbana City Council; and

**WHEREAS**, on August 7, 2017, the Urbana City Council held a public hearing on the proposed annexation agreement; and

**WHEREAS**, the City Council has determined that the proposed annexation agreement is in conformance with the goals and objectives of the City of Urbana's 2005 Comprehensive Plan; and

**WHEREAS**, the City Council, having duly considered all matters pertaining thereto, finds and determines that the proposed annexation agreement will not negatively impact the City of Urbana and would be in the best interests of the City of Urbana and its citizens.

# NOW, THEREFORE, BE IT ORDAINED BY THE CITY COUNCIL OF THE CITY OF URBANA, ILLINOIS, as follows:

#### Section 1.

An annexation agreement between the City of Urbana, Illinois, and David Borchers, in substantially the form of the copy of said agreement attached hereto and hereby incorporated by reference, be and the same is hereby authorized and approved.

#### Section 2.

The Mayor of the City of Urbana, Illinois, be and the same is hereby authorized to execute and deliver and the City Clerk of the City of Urbana, Illinois, be and the same is hereby authorized to

attest to said execution of said annexation agreement as so authorized and approved for and on behalf of the City of Urbana, Illinois.

#### Section 3.

The City Clerk is directed to record a certified copy of this Ordinance and the annexation agreement herein approved, as amended, with the Recorder of Deeds of Champaign County, Illinois.

This Ordinance is hereby passed by the affirmative vote, the "ayes" and "nays" being called, of two-thirds of the corporate authorities then holding office (6 of 8 votes) of the City of Urbana, Illinois, at a meeting of the corporate authorities.

#### Section 4.

The City Clerk is directed to publish this Ordinance in pamphlet form by authority of the corporate authorities, and this Ordinance shall be in full force and effect from and after its passage and publication in accordance with Section 1-2-4 of the Illinois Municipal Code.

This Ordinance is hereby passed by the affirmative vote, the "ayes" and "nays" being called, of a majority of the members of the Council of the City of Urbana, Illinois, at a meeting of said Council.

PASSED BY THE CITY COUNCIL this day of	f
AYES:	
NAYS:	
ABSTAINED:	
<b>APPROVED BY THE MAYOR</b> this day of _	Charles A. Smyth, City Clerk
	Diane Wolfe Marlin, Mayor

## **Annexation Agreement**

This Annexation Agreement is made between the City of Urbana, Illinois ("Urbana") and David Borchers, (the "Owner"), each a "party" and together the "parties," and is effective on the last date signed by a party hereto. The parties agree as follows:

1. **The Property**. The Owner is the owner of record of the real property commonly known as 801 North Smith Road, having permanent index number 30-21-10-301-001, consisting of approximately 11.47 acres in unincorporated Champaign County (the "Property"). The Property is legally described on Exhibit A. Exhibit B is a true and accurate representation of the Property.

#### 2. Annexation.

- A. The Owner and Urbana shall take all actions necessary or appropriate to cause the Property to be validly annexed to Urbana as provided in this agreement and pursuant to the provisions of 65 ILCS 5/11-15.1-1 *et seq.*, as amended. The Property is contiguous to Urbana and may be immediately annexed.
- B. The Owner hereby waives all rights to disconnect the Property from Urbana during the term of this agreement.

#### 3. **Zoning**.

- A. <u>Classification</u>. Upon passage of the ordinance annexing the Property to Urbana, Urbana shall classify the Property as part of the IN-1 Light Industrial/Office zoning district. Urbana shall not rezone the Property during the term of this agreement except upon a written amendment to this agreement.
- B. <u>Land Use Restrictions</u>. The Owner may use the Property for any permitted use allowed in the IN-1 Light Industrial/Office district, as provided for in the Urbana Zoning Ordinance, except the following: "Convenience Store," "Motor Bus Station," "Truck Terminal/Truck Wash," "Automobile Truck, Trailer, or Boat Sales or Rental," "Gasoline Station," "Truck Rental," "Truck Stop," "Lumber Yard," and "Towing Service."
- C. Ordinance amendments. Urbana reserves the right to amend the Urbana City Code and the Urbana Zoning Ordinance even if such amendment affects the Property. During the twenty (20) years following the effective date of this agreement, unless the Owner or successor or successors in title consent, Urbana shall not enforce any ordinance applicable to the Property relating to subdivision controls, zoning, official plans, or occupancy permits and related restrictions that is more restrictive or that imposes greater obligations than (1) the ordinances of Urbana in force on the effective date of this agreement; or (2) the terms of this agreement.
- D. <u>Rezoning</u>. The Owner shall not petition for Champaign County rezoning of the Property without a written amendment to this agreement.

#### 4. Owner's duties.

- A. <u>Before annexation</u>. At all times prior to annexation, the Owner shall have the following duties.
  - (1) Compliance with law. Except as otherwise provided in this agreement, the Owner shall use the Property in compliance with all applicable federal and state laws and all Urbana zoning and building codes and regulations in effect on the effective date of this agreement or an amendment thereto.
  - Annexation petition upon transfer. As a condition of a transfer of ownership of the whole or any part of the Property, the Owner shall require the new owner and all electors who will reside on the Property so conveyed to sign a legally sufficient irrevocable petition for annexation. Not more than 10 days after the transfer occurs, the Owner shall deliver such petition to Urbana's Planning Division Manager. As a condition of any subsequent sale of the whole or any part of the Property, the Owner shall also require the subsequent owner to obtain an irrevocable petition for annexation from succeeding buyers and electors who will reside on the property and to deliver such petition to Urbana's Planning Division Manager not more than 10 days after the transfer occurs, for as long as this agreement is in effect. If the Owner fails to comply with this subsection, and if annexation of the Property or any part of it is delayed or contested by any subsequent owner as a result, the Owner shall be liable to Urbana for all real estate taxes and other taxes that would have been due to Urbana had annexation been completed as provided herein.
  - (3) Recording of covenants. If Urbana has not already annexed the Property, the Owner shall record covenants in a form approved by Urbana's Legal Division containing notice that each subsequent owner and elector residing on the Property is required to sign a petition for annexation at Urbana's request. In addition to recording this notice in the covenants applicable to the whole Property, the Owner shall record this notice in the chain of title of each individual permanent index number assigned to any division of the Property.
- B. <u>After annexation</u>. At all times after annexation, the Owner shall have the following duties.
  - (1) Zoning designation. The Owner shall comply with all applicable provisions of the Urbana Zoning Ordinance, including those relating to nonconforming structures and uses. The Owner shall accept the Urbana IN-1 Light Industrial/Office zoning classification, as provided for in the Urbana Zoning Ordinance, as amended.
  - (2) Code compliance. The Owner shall comply with all Urbana ordinances in effect unless expressly waived or varied in this agreement. The Owner shall cause all new development, construction, or additions on the Property to comply with the site plan for the Property, if any, and all codes, rules, regulations, orders, and other requirements of Urbana. The Owner shall submit all building construction and landscaping plans to Urbana for review and shall pay all building permit fees.

- (3) Conditional Use Permit. The Owner shall comply with the following conditions of a Conditional Use Permit granted by Section 5.B of this agreement, which will allow for the use of a construction yard on the Property in accordance with Urbana Zoning Ordinance Table IV-1:
  - (a) The Conditional Use Permit will be applicable only to the confines of the Property.
  - (b) The Conditional Use Permit approves a construction yard on said Property, in the approximate location depicted in the attached Exhibit C General Area Plan.
- (4) Along with any Building Permit application, the Owner shall submit to Urbana a landscape plan for the southern and eastern boundaries of the Property to include additional landscape screening beyond that required by the Urbana Zoning Ordinance as specified below:
  - (a) The Owner shall plant evergreen trees and shrubs at a rate of one tree and three shrubs two alternating rows of evergreen trees at a rate of one tree for every 30 linear feet, or fraction thereof, rather than the Urbana Zoning Ordinance requirement of one tree and three shrubs for every 40 linear feet. in each row.
  - (b) Evergreen trees shall be at least four feet in height at the time of planting.
  - (c) There shall be a minimum distance of 15 feet between each row of evergreen trees.
  - (d) The Owner shall plant the first 200 feet of evergreen trees and shrubs on the northeast frontage along Smith Road before Urbana issues a final certificate of occupancy for the construction yard.
- (5) Any subsequent development of the Property will require the planting of additional landscaping screening <u>as provided in this section</u>.
- (6) Any building must maintain a minimum setback of 25 feet from the eastern and southern boundaries of the Property.
- 5. **Urbana's duties**. Urbana shall have the following duties.
  - A. <u>Annexation</u>. Urbana shall annex the Property in accordance with the terms and conditions set forth in this agreement. Urbana shall enact all ordinances and resolutions necessary to effectuate this agreement.
  - B. <u>Conditional Use Permit</u>. Urbana shall issue a Conditional Use Permit to allow the Owner to operate a construction yard in the IN-1 Light Industrial/Office zoning district, subject to the conditions specified in Section 4.B.3 of this agreement.
- 6. **Owner's representations**. The Owner represents to Urbana as follows.
  - A. <u>Consent of lender</u>. If a mortgage or other lien encumbers the Property, the Owner has provided Urbana with a written acknowledgement from each

- mortgagee, lienholder, and holder of any security interest affecting title to the Property, or any part thereof, that this agreement will at all times inure to the benefit of and be binding upon such mortgagee, lienholder, or other person having an interest in the Property.
- B. <u>Petition for annexation</u>. The Owner has filed with Urbana a written petition signed by the Owner and all electors residing on the Property requesting annexation of the Property to Urbana and being in proper form to allow annexation of the Property pursuant to the Illinois Municipal Code, as amended.
- 7. **Urbana's representations**. Urbana represents to the Owner as follows:
  - A. <u>Authority</u>. The person signing this agreement on behalf of Urbana has been authorized and empowered to enter into this agreement by and on behalf of Urbana; and Urbana has taken or will take all actions necessary to authorize the execution, delivery, and performance of this agreement.
  - B. <u>Public hearings</u>. Prior to execution of this agreement, Urbana has held all public hearings required by law.
- 8. **Term**. This agreement will be binding upon the parties and their respective successors and assigns for 20 years commencing as of the effective date of this agreement. If any of the terms of this agreement, or the annexation or zoning of the Property, is challenged in any court proceeding, or if Urbana files a court action to enforce this agreement, then, to the extent permitted by law, the period of time during which such litigation is pending will not be included in calculating the term of this agreement. The expiration of the term of this agreement will not affect the continuing validity of the zoning of the Property or any ordinance enacted by Urbana pursuant to this agreement.
- 9. **Enforcement**. Any party, or the successor or successors in title of any party hereto, may either in law or in equity, by suit, action, mandamus, injunction, or other proceedings enforce, and compel performance of this agreement. Upon breach by the Owner, or the successor or successors in title of the Owner, Urbana may refuse the issuance of any permits or other approvals or authorizations relating to development of or construction on the Property.
- 10. **Indemnification**. The Owner shall indemnify and defend Urbana, its officers, employees, and agents against all claims, liability, or damage, including without limitation attorney's fees, arising from or in any way related to the performance or failure to perform the provisions of this agreement, except to the extent caused by the gross negligence or willful misconduct of Urbana, its officers, employees, or agents. This section will survive the termination of this Agreement.
- 11. **Entire agreement**; **amendments**. This agreement constitutes the entire agreement between the parties, supersedes all other agreements or understandings between them pertaining to the matter of this agreement, and may not be modified or rescinded except by a writing signed by both parties.
- 12. **Assignment**. The Owner's rights and privileges provided pursuant to this agreement are personal to the Owner and are not assignable or voluntarily transferable by the Owner without the express written consent of Urbana, which consent shall not be unreasonably withheld. Such consent will not constitute an amendment to this agreement and may be given without the requirement of notice or a public hearing, except as required by the

Illinois Open Meetings Act. The Owner's obligations, undertakings, and guarantees specifically made in this agreement will continue in full force and effect and will not be affected insofar as Urbana is concerned by any sale, transfer, or assignment of any interest in any portion of the Property.

13. **Notices**. Except where the terms of this agreement expressly provide otherwise, the parties shall give all notices required or permitted by this agreement in writing, addressed as set forth below, unless another address is provided in writing. Notices will be deemed given when personally delivered; deposited in the U.S. mail, postage prepaid, first class; or delivered to a commercial courier.

<u>Urbana</u>: City of Urbana Planning Division Manager, 400 S. Vine Street, Urbana, Illinois 61801

Owner: David Borchers, 203 S. Staley Road, Champaign, Illinois 61822

- 14. **Waiver**. The failure of either party to insist upon the strict and prompt performance of any term, covenant, or condition of this agreement will not be deemed to waive or to relinquish that party's right thereafter to enforce any such term, covenant, or condition unless the party's waiver is in writing.
- 15. **Severability**. If any court of competent jurisdiction invalidates any provision of this agreement, other than the provisions relating to the requested zoning changes and the ordinances adopted in connection therewith, such provision will be deemed to be excised here from, and the invalidity thereof shall not affect any of the other provisions contained herein.
- 16. **No presumption**. The parties have had full opportunity to review and to participate in the drafting of this agreement and all documents attached as exhibits. Accordingly, the parties shall construe this agreement without regard to any presumption or other rule of construction whereby any ambiguities within this agreement would be construed or interpreted against the party causing the document to be drafted.
- 17. **City Council approval**. This agreement will be valid only after the Urbana City Council approves it by resolution or ordinance.
- 18. **Covenant running with the land**. The terms of this agreement constitute a covenant running with the land and will inure to the benefit of and be binding upon the successors in title and assigns of the Owner and each of them, as to all or any part of the Property, and upon the successor municipalities of Urbana and the successor corporate authorities of each of them.
- 19. **Recording of agreement**. Not more than 30 days after the effective date of this agreement, Urbana shall record this agreement, or a suitable memorandum hereof, in the Champaign County Office of the Recorder of Deeds at the Owner's sole cost and expense.
- 20. **Exhibits**. All exhibits and schedules attached to this agreement are incorporated into this agreement and are made a part of this agreement by this reference.
- 21. **Third-party beneficiaries**. This agreement is made for the mutual benefit of the parties hereto and is not intended to confer any rights to any third party. No third party may bring any action to enforce any of the terms herein.

# [Signature page follows]

The duly authorized representatives of the Owner and Urbana are signing this agreement on the dates stated below their signatures.

David Borchers				City of Urbana, Illinois	
			By:		
Date:			- 3 ·	Diane Wolfe Marlin	
Bato.				Mayor	
				Date:	
				Attest:	
				Charles A. Smyth	
				City Clerk	
STATE OF ILLIN	OIS	)			
COUNTY OF CHA	MPAIGN	)	SS.		
hereby certify the name is subscribe acknowledged the	nat David Bo ned to the fo nat he or sh	orchers person oregoing instru e signed, seale	ally kn ıment, ed and	e said County, in the State aforest own to me to be the same person appeared before me this day in p delivered the said instrument as s therein set forth.	whose erson and
GIVEN under my	hand and	official seal, th	is	day of	2017.
			No	tary Public	
Attachments:	Exhibit A Exhibit B Exhibit C	Legal Descrip Annexation Pl General Area	lat		

## Exhibit A: Legal Description

A part of the Southwest Quarter of Section 10, Township 19 North, Range 9 East of the Third Principal Meridian, Champaign County, Illinois being more particularly described as follows:

The West 6 acres of Lot 1 of a Subdivision of the West Half of the Southwest Quarter of Section 10, Township 19 North, Range 9 East of the Third Principal Meridian, according to the division of the Estate of Jacob Smith, deceased, as shown by Plat in Circuit Court Record "D" at Page 223, Records of Champaign County, Illinois;

### AND;

Commencing at the Quarter comer to Sections 9 and 10 Township 19 North, Range 9 East of the Third Principal Meridian; thence South 330.25 feet to the Northwest corner of Lot 4 of a Subdivision of the West Half of the Southwest Quarter of Section 10, Township 19 North, Range 9 East of the Third Principal Meridian, according to the division of the Estate of Jacob Smith, deceased, as shown by Plat in Circuit Court Record "D" at Page 224, for a point of beginning; thence East along the North line of Lots 4 and 3 of said Subdivision, 880. 74 feet to the Northeast comer of said Lot 3; thence South along the East line of said Lot 3, 270.68 feet; thence West parallel with the North line of said Lots 3 and 4, 880.96 feet to the West line of said Lot 4, thence North along the West line of said Lot 4, 270.68 feet to the point of beginning, of Champaign County, Illinois.

### Except;

That portion of the Smith Road Right-of-Way lying within the above described tracts, containing 13,426.659 S.F. (0.308 acres), more or less.

Said tracts containing 11.162 acres, more or less and being commonly known as 801 North Smith Road, and having a Permanent Identification Number of 30-21-10-301-001 all being situated in Urbana Township, Champaign County, Illinois.

Together with the following described adjacent public Right-of-Way, which is by operation of the law, automatically annexed with the adoption of an annexation ordinance pertaining to this tract:

That portion of Smith Road Right-of-Way, not previously annexed into the City of Urbana, lying adjacent to the herein annexed tract, being sixty-six feet (66') in width and encompassing 35,305.380 S.F. (0.811 acres), more or less.

A part of the Southwest Quarter of Section 10, Township 19 North, Range 9 East of the Third Principal Meridian, Champaign County, Illinois being more particularly described as follows:

The West 6 acres of Lot 1 of a Subdivision of the West Half of the Southwest Quarter of Section 10, Township 19 North, Range 9 East of the Third Principal Meridian, according to the division of the Estate of Jacob Smith, deceased, as shown by Plat in Circuit Court Record "D" at Page 223, Records of Champaign County, Illinois;

Exhibit B:

AND;

Annexation Plat

Commencing at the Quarter corner to Sections 9 and 10 Township 19 North, Range 9 East of the Third Principal Meridian; thence South 330.25 feet to the Northwest corner of Lot 4 of a Subdivision of the West Half of the Southwest Quarter of Section 10, Township 19 North, Range 9 East of the Third Principal Meridian, according to the division of the Estate of Jacob Smith, deceased, as shown by Plat in Circuit Court Record "D" at Page 224, for a point of beginning; thence East along the North line of Lots 4 and 3 of said Subdivision, 880. 74 feet to the Northeast corner of said Lot 3; thence South along the East line of said Lot 3, 270.68 feet; thence West parallel with the North line of said Lots 3 and 4, 880.96 feet to the West line of said Lot 4, thence North along the West line of said Lot 4, 270.68 feet to the point of beginning, of Champaign County, Illinois.

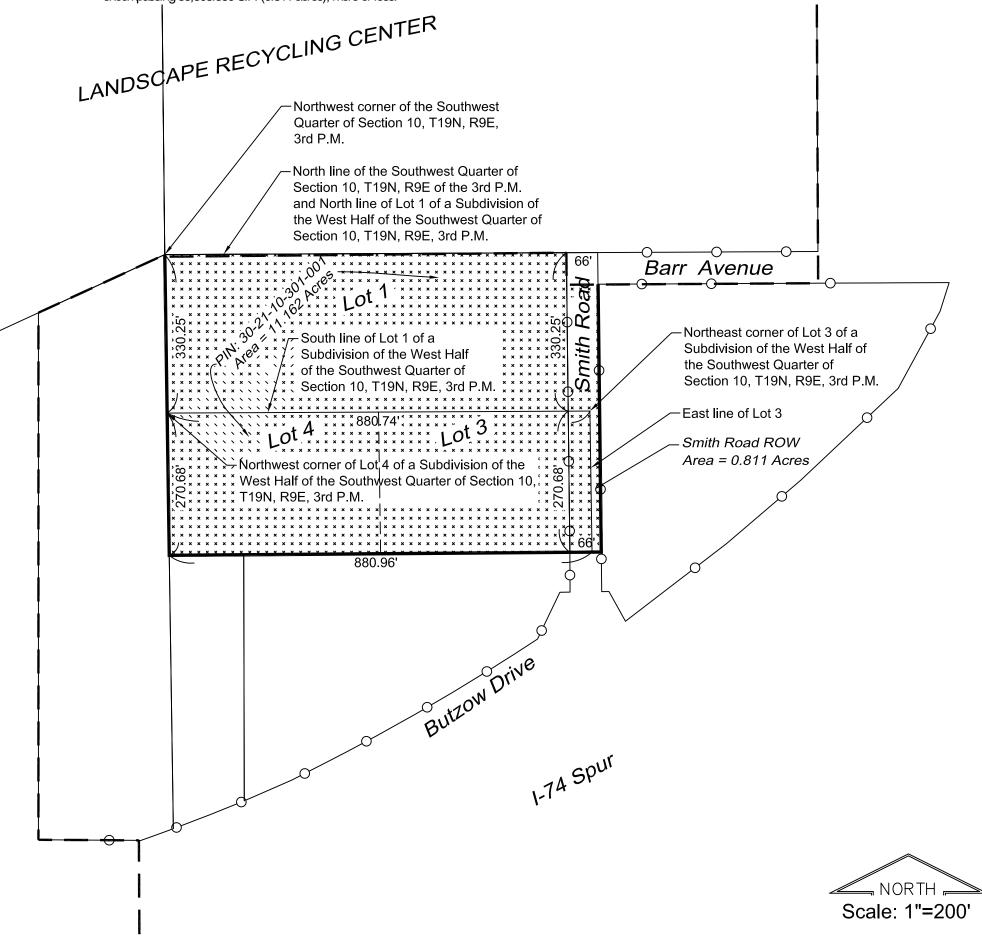
Except;

That portion of the Smith Road Right-of-Way lying within the above described tracts, containing 13,426.659 S.F. (0.308 acres), more or less.

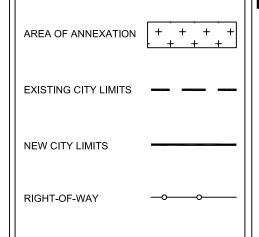
Said tracts containing 11.162 acres, more or less and being commonly known as 801 North Smith Road, and having a Permanent Identification Number of 30-21-10-301-001 all being situated in Urbana Township, Champaign County, Illinois.

Together with the following described adjacent public Right-of-Way, which is by operation of the law, automatically annexed with the adoption of an annexation ordinance pertaining to this tract:

That portion of Smith Road Right-of-Way, not previously annexed into the City of Urbana, lying adjacent to the herein annexed tract, being sixty-six feet (66') in width and encompassing 35,308.380 S.F. (0.811 acres), more or less.



MAP SHOWING AREA ANNEXED BY CITY ORDINANCE #2017-XX-XXX CITY OF URBANA, ILLINOIS CHAMPAIGN COUNTY DATE: AUGUST XX, 2017







CITY ENGINEER/PUBLIC WORKS DIRECTOR

CAD: B.W.F. 7/10/2017 CHECKED: W.R.G. 711/2017



#### ORDINANCE NO. 2017-08-039

#### AN ORDINANCE ANNEXING CERTAIN TERRITORY TO THE CITY OF URBANA

(801 North Smith Road / David Borchers)

WHEREAS, the hereinafter described territory is situated in unincorporated territory adjacent to and contiguous to the City of Urbana, Illinois, is part of the Edge-Scott Fire Protection District, and includes certain territory within the Urbana Township, and notice was given to the Trustees of said Fire Protection District, the Board of Township Trustees, and the Township Clerk, Supervisor, and Commissioner of Highways, said notices being mailed on July 14, 2017, that this Ordinance would be voted upon at the regular meeting of this Council at 7:00 p.m. on August 7, 2017, and the affidavit of mailing such notices was duly recorded with the Recorder of Deeds of Champaign County, Illinois on July 31<sup>st</sup>, 2017; and

**WHEREAS**, a written petition signed by all of the Owners of Record and at least fifty-one percent (51%) of the electors residing therein, of all land within such territory, has been filed with the City Clerk of the City of Urbana, Illinois, requesting annexation thereof to the City of Urbana; and

**WHEREAS**, the City Council passed Ordinance No. 2017-08-038 approving and authorizing the execution of an annexation agreement; and

WHEREAS, the territory to be annexed by this Ordinance is presently located within Champaign County's AG-2 Single Family Residence zoning district and upon annexation will be classified upon annexation as City of Urbana IN-1 Light Industrial/Office, in accordance with the above-referenced annexation agreement; and

WHEREAS, said petition complies with all requirements of the law; and

**WHEREAS**, the majority of the Members of the Council are of the opinion that it would be for the best interests of the people of the City of Urbana, Illinois, that said territory be annexed to and made a part of the said City.

# NOW, THEREFORE, BE IT ORDAINED BY THE CITY COUNCIL OF THE CITY OF URBANA, ILLINOIS, as follows:

#### Section 1.

The following described territory be and the same is hereby annexed to the City of Urbana, Illinois:

A part of the Southwest Quarter of Section 10, Township 19 North, Range 9 East of the Third Principal Meridian, Champaign County, Illinois being more particularly described as follows:

The West 6 acres of Lot 1 of a Subdivision of the West Half of the Southwest Quarter of Section 10, Township 19 North, Range 9 East of the Third Principal Meridian, according to the division of the Estate of Jacob Smith, deceased, as shown by Plat in Circuit Court Record "D" at Page 223, Records of Champaign County, Illinois;

and

Commencing at the Quarter comer to Sections 9 and 10 Township 19 North, Range 9 East of the Third Principal Meridian; thence South 330.25 feet to the Northwest corner of Lot 4 of a Subdivision of the West Half of the Southwest Quarter of Section 10, Township 19 North, Range 9 East of the Third Principal Meridian, according to the division of the Estate of Jacob Smith, deceased, as shown by Plat in Circuit Court Record "D" at Page 224, for a point of beginning; thence East along the North line of Lots 4 and 3 of said Subdivision, 880. 74 feet to the Northeast comer of said Lot 3; thence South along the East line of said Lot 3, 270.68 feet; thence West parallel with the North line of said Lots 3 and 4, 880.96 feet to the West line of said Lot 4, thence North along the West line of said Lot 4, 270.68 feet to the point of beginning, of Champaign County, Illinois.

#### Except

That portion of the Smith Road Right-of-Way lying within the above described tracts, containing 13,426.659 S.F. (0.308 acres), more or less.

Said tracts containing 11.162 acres, more or less and being commonly known as 801 North Smith Road, and having a Permanent Identification Number of 30-21-10-301-001 all being situated in Urbana Township, Champaign County, Illinois.

Together with the following described adjacent public Right-of-Way, which is by operation of the law, automatically annexed with the adoption of an annexation ordinance pertaining to this tract:

That portion of Smith Road Right-of-Way, not previously annexed into the City of Urbana, lying adjacent to the herein annexed tract, being sixty-six feet (66') in width and encompassing 35,305.380 S.F. (0.811 acres), more or less.; and

The above-described territory, prior to annexation, has the permanent index number 30-21-10-301-001, and following annexation the said territory should bear the permanent index number 91-21-10-301-001.

#### Section 2.

The City Clerk is authorized and directed to record a certified copy of this Ordinance, together with an accurate map of the territory herein above described, in the Office of the Recorder of Deeds and in the Office of the County Clerk and County Election Authority of Champaign County, Illinois.

#### Section 3.

The Zoning Ordinance of the City of Urbana, Illinois, and the Zoning Map of the City of Urbana, Illinois, are hereby amended to classify the territory herein annexed as IN-1 Light Industrial/Office upon annexation in accordance with an annexation agreement approved and authorized on August 21, 2017, by Ordinance No. 2017-08-038.

#### Section 4.

The territory annexed herein is assigned to City of Urbana Ward 5.

#### Section 5.

To avoid uncertainty regarding public safety responsibilities concerning the property herein annexed, this Ordinance shall take effect at noon on the 10th day following its passage by the Urbana City Council.

This Ordinance is hereby passed by the affirmative vote, the "ayes" and "nays" being called, of a majority of the corporate authorities (5 of 8 votes) of the City of Urbana, Illinois, at a meeting of said corporate authorities.

PASSED BY THE CITY COUNCIL this day o	f
AYES:	
NAYS:	
ABSTAINED:	
	Charles A. Smyth, City Clerk
<b>APPROVED BY THE MAYOR</b> this day of	, , , ,
APPROVED BY THE MATOR tims day of _	·
	Diane Wolfe Marlin, Mayor

A part of the Southwest Quarter of Section 10, Township 19 North, Range 9 East of the Third Principal Meridian, Champaign County, Illinois being more particularly described as follows:

The West 6 acres of Lot 1 of a Subdivision of the West Half of the Southwest Quarter of Section 10, Township 19 North, Range 9 East of the Third Principal Meridian, according to the division of the Estate of Jacob Smith, deceased, as shown by Plat in Circuit Court Record "D" at Page 223, Records of Champaign County, Illinois; AND:

Commencing at the Quarter corner to Sections 9 and 10 Township 19 North, Range 9 East of the Third Principal Meridian; thence South 330.25 feet to the Northwest corner of Lot 4 of a Subdivision of the West Half of the Southwest Quarter of Section 10, Township 19 North, Range 9 East of the Third Principal Meridian, according to the division of the Estate of Jacob Smith, deceased, as shown by Plat in Circuit Court Record "D" at Page 224, for a point of beginning; thence East along the North line of Lots 4 and 3 of said Subdivision, 880. 74 feet to the Northeast corner of said Lot 3; thence South along the East line of said Lot 3, 270.68 feet; thence West parallel with the North line of said Lots 3 and 4, 880.96 feet to the West line of said Lot 4, thence North along the West line of said Lot 4, 270.68 feet to the point of beginning, of Champaign County, Illinois.

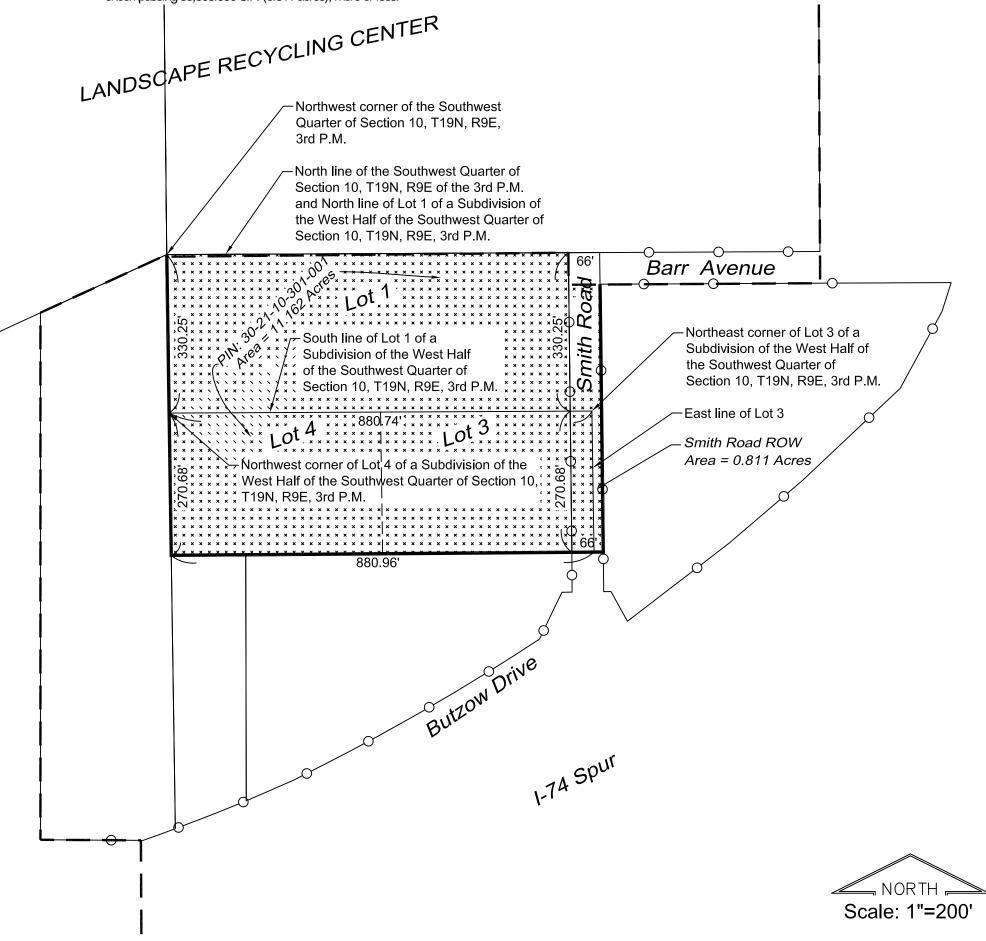
Except;

That portion of the Smith Road Right-of-Way lying within the above described tracts, containing 13,426.659 S.F. (0.308 acres), more or less.

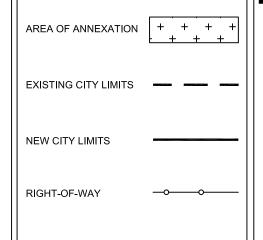
Said tracts containing 11.162 acres, more or less and being commonly known as 801 North Smith Road, and having a Permanent Identification Number of 30-21-10-301-001 all being situated in Urbana Township, Champaign County, Illinois.

Together with the following described adjacent public Right-of-Way, which is by operation of the law, automatically annexed with the adoption of an annexation ordinance pertaining to this tract:

That portion of Smith Road Right-of-Way, not previously annexed into the City of Urbana, lying adjacent to the herein annexed tract, being sixty-six feet (66') in width and encompassing 35,308.380 S.F. (0.811 acres), more or less.



MAP SHOWING AREA ANNEXED BY CITY ORDINANCE #2017-XX-XXX CITY OF URBANA, ILLINOIS CHAMPAIGN COUNTY DATE: AUGUST XX, 2017



# ENGINEERING DIVISION



CITY ENGINEER/PUBLIC WORKS DIRECTOR

CAD: B.W.F. 7/10/2017 CHECKED: W.R.G. 711/2017