DEPARTMENT OF COMMUNITY DEVELOPMENT SERVICES



Planning Division

memorandum

TO: Mayor Laurel Lunt Prussing

FROM: Elizabeth H. Tyler, FAICP

DATE: March 3, 2016

SUBJECT: Plan Case 2268-M-16: A request by the Urbana Zoning Administrator to rezone 305 and 307 East Elm Street, 205 South Urbana Avenue, and 306 and 308 East Green Street from R-5, Medium High Density Multiple-Family Residential Zoning District and R-6, High Density Multiple-Family Residential Zoning District to B-4, Central Business Zoning District

Introduction and Background

The Zoning Administrator has submitted an application for an amendment to the zoning map for five properties as follows:

- To rezone 305 East Elm Street, and 306 and 308 East Green Street from R-5, Medium High Density Multiple-Family Residential Zoning District to B-4, Central Business Zoning District; and
- To rezone 307 East Elm Street and 205 South Urbana Avenue from R-6, High Density Multiple-Family Residential Zoning District to B-4, Central Business Zoning District.

These five properties are owned by the City of Urbana and are currently vacant. The subject properties comprise the eastern half of a complete city block proposed for redevelopment. The entire block was assembled by the City between 1990 and 2011, and has since been marketed for infill redevelopment by the City of Urbana. The combined lot area of the parcels proposed for rezoning is 0.83 acres in area, while the entire redevelopment area is 1.7 acres in area. The five subject properties, purchased by the City in 2010, previously contained eight single-family homes which have since been demolished. The remainder of the block (west of the alley) is already zoned B-4, Central Business, and contains a City parking lot on the southern portion (purchased by the City in 1990) and the former Urbana Tire building on the northern portion (purchased in 2011).

The City of Urbana first issued a Request for Proposals (RFP) in 2011 seeking proposals for public-private partnerships to redevelop the full block with an urban style mixed-use development. That call resulted in the City accepting a proposal from Olsen & Associates for a six-story mixed-use building on the site with below-grade parking. When that proposal did not come to fruition, the City initiated a second RFP in 2014 with the assistance of commercial

broker CBRE. The second RFP was issued in 2015 and resulted in the City accepting a proposal from TWG Development, LLC, of Indianapolis. The proposed development is still in the planning stage and is anticipated to consist of a four-story building with ground-floor retail, upper story apartments, and below-grade parking. The current zoning of the parcels on the east side of the redevelopment site would not allow for the full-block redevelopment to proceed and are not consistent with the Future Land Use in the Comprehensive Plan. The proposed rezoning would remedy the split zoning of the redevelopment site and allow for the TWG project to proceed.

Pursuant to the Urbana Zoning Ordinance, City Council may either approve or deny the proposed rezoning request. At their February 18, 2016 meeting, the Urbana Plan Commission voted eight ayes to zero nays to recommend that City Council approve the proposed rezoning. The Commission asked staff to clarify what would happen with the property should the rezoning be approved and the development agreement subsequently fall through. Staff indicated that the development agreement could be structured such that ownership of the property would revert to the City should the developer fail to complete the project as specified in the agreement. Plan Commission also provided comments that were not directly related to the proposed rezoning, stating that this was their only chance to weigh in on the proposed redevelopment, use of high-quality materials on the interior and exterior of the building, and to include improvements to Urbana Avenue as part of a future TIF district.

Adjacent Land Uses, Zoning, and Comprehensive Plan Designations

The City-owned redevelopment area consists of the entire 200 block of South Vine Street, bounded by Vine Street, Urbana Avenue, Elm Street and Green Street. Properties proposed to be rezoned are on the eastern half of this block. These properties are currently zoned R-5 and R-6, and are proposed to be rezoned to B-4 as part of this application. The western half is currently zoned B-4, Central Business, and contains a City parking lot and a vacant building.

The properties surrounding the subject site are all zoned for medium-high to high density residential uses or for central business. To the north of the redevelopment area is an oil-change service station (zoned B-4, Central Business), two vacant lots (zoned R-5 and R-6, Multiple Family Residential), and a vacant single family house (zoned R-5). To the east are two single family houses, a vacant lot, and a parking lot for an adjacent apartment building, all zoned R-5. To the south are parking lots for the City Building, zoned R-5. The following table summarizes the zoning, existing land uses, and future land use designations from the Comprehensive Plan for the parcels that make up the proposed development and surrounding properties. Exhibits A, B and C illustrate these for the larger surrounding area.

Location	Zoning	Existing Land Use	Comprehensive Plan Future Land Use
Site	R-5, R-6, Medium- High and High Density Multiple Family Residential	Vacant	Central Business
North	R-5, Medium-High Density Multiple Family Residential	Vacant Single Family Home; Vacant Lot	Central Business
South	R-5, Medium-High Density Multiple Family Residential	City Parking Lots	Institutional
East	R-5, Medium-High Density Multiple Family Residential	Single Family Homes, Vacant Lot, Apartment Parking Lot	Residential – Urban Pattern
West	B-4, Central Business	City Parking Lot, Vacant	Central Business

Comprehensive Plan

The 2005 Urbana Comprehensive Plan identifies the future land use for the site as "Central Business," supporting the current request to rezone the properties to the B-4, Central Business District designation. The Comprehensive Plan defines "Central Business" as follows:

The Central Business land use designation is exemplified by Downtown Urbana but also includes other mixed-use areas. Contains a dense, highly intensive land use pattern focusing on an urban style of development and architecture. Pedestrian, bicycle and transit access are emphasized to ensure areas are walkable. Contains a mix of land uses ranging from commercial, high-density residential, office, and well as institutional. Mixed-use developments offer residential uses above first floor commercial and office space.

The following Comprehensive Plan Goals and Objectives also pertain to the rezoning:

Goal 2.0 New development in an established neighborhood will be compatible with the overall urban design and fabric of that neighborhood.

Objectives

2.4 Promote development that residents and visitors recognize as being of high quality and aesthetically pleasing.

Goal 4.0 Promote a balanced and compatible mix of land uses that will help create long-term, viable neighborhoods.

Objectives

4.1 Encourage a variety of land uses to meet the needs of a diverse community.

- 4.2 Promote the design of new neighborhoods that are convenient to transit and reduce the need to travel long distances to fulfill basic needs.
- 4.3 Encourage development patterns that offer the efficiencies of density and a mix of uses.

Goal 18.0 Promote infill development.

Objectives

18.1 Promote the redevelopment of underutilized property using techniques such as tax increment financing, redevelopment loans/grants, enterprise zone benefits, marketing strategies, zoning incentives, etc.

Goal 22.0 Increase the vitality of downtown Urbana as identified in the *Downtown* Strategic Plan and Annual Action Plan.

Objectives

- 22.1 Promote the creation of housing in downtown Urbana.
- 22.4 Encourage public/private partnerships to foster new development in the downtown area.
- 22.5 Use tax increment financing to promote new development and redevelopment opportunities, mini-parks and plazas.
- 22.6 Continue to improve the public infrastructure of parking lots and streetscapes.

Goal 25.0 Create additional commercial areas to strengthen the city's tax base and service base.

Objectives

- 25.1 Provide a sufficient amount of land designated for various types of community and regional commercial uses to serve the needs of the community.
- 25.2 Promote new commercial areas that are convenient to existing and future neighborhoods.

The proposed rezoning would contribute toward several of these goals. It would allow for the City to enter into a public-private partnership to redevelop an infill site in Urbana's Downtown with a mixed-use project. This redevelopment would improve utilities, streetscape and pedestrian access to the site, and would bring as many as 300 new residents to the Downtown area. It would also provide for additional retail use along Vine Street, helping to add to the vitality of this portion of Downtown.

2012 Downtown Urbana Plan

The 2012 Downtown Urbana Plan shows the subject property as a "Key Redevelopment Site". It notes that the site should be built close to the sidewalk along Vine Street and that the development should relate to the neighborhood along Urbana Avenue. The plan contains the following goals and strategies related to the proposed rezoning:

Goals

A Strengthen economic activity in downtown Urbana.

- Al Attract a greater number of and more diverse commercial uses downtown, including businesses for everyday needs, food and beverage shops, and niche apparel stores.
- B Promote context-appropriate urban-style infill development to extend downtown's core character.
- B1 Promote infill developments that relate to the street and are compatible with surrounding buildings.
- B2 Promote compact, walkable development near the downtown core and transit corridors.
- B3 Encourage public/private partnerships to foster new development in the downtown area.
- *B4* Use tax increment financing to promote new development and redevelopment opportunities and public spaces.
- B5 Encourage ground-floor retail and restaurant uses in new development, especially in City-assisted projects.
- *B6 Proactively identify underutilized properties and engage their owners to envision and realize redevelopment opportunities.*

C Increase downtown's vitality by attracting more residents and visitors.

C1 Increase the quantity and variety of housing options downtown and encourage upper-story residential uses, especially in City-supported developments.

Implementation Table

- Goal B: Promote context-appropriate urban-style infill development to extend Downtown's core character.
 - Redevelop vacant and underutilized lots and parking lots
 - Redevelop Goodyear block

Discussion

The subject properties represent one half of the 200 block of South Vine Street (also known as the "Goodyear Block" or the "Block North of City Hall"). In 2011, and again in 2015, the City issued a Request for Proposals (RFP) to seek a developer to redevelop this block with an urban style, mixed-use development. The RFPs specified that the site would be rezoned to B-4, Central Business District in accordance with the Comprehensive Plan. In 2011 the successful RFP respondent was unable to secure funding for the project proposed at that time. Following a second RFP issued in 2015, the City has been in negotiation with the selected developer, TWG Development, LLC, of Indianapolis, to enter into a development agreement for the site. TWG proposes to construct an urban, mixed-use development that will consist of the following:

- Four stories above ground (approximately 45 to 50 feet tall at Vine Street)
- Up to 198 market rate residential units (in a combination of flats and, potentially, walk-up townhomes)
- 5,000 square feet of commercial space, with outdoor seating
- 4,500 square feet of amenity space, including a swimming pool
- Interior courtyard
- 200 below-grade parking spaces, with access from Urbana Avenue
- Total floor area of 200,030 square feet

These elements are preliminary at this point, but give an indication as to the potential scale and configuration of the proposed development. As the site itself is 78,857 square feet in area, the proposed project would have a floor area ratio just above 2.5. The exact configuration of the building and open space have not yet been finalized. The developer has agreed to work with the City to create an attractive, context-sensitive design and to seek input from interested residents. On January 12, 2016, members of the Urbana City Council, City staff and two residents from the adjacent Historic East Urbana Neighborhood Association (HEUNA) attended a tour of TWG Development projects in Indianapolis, Indiana. Information on TWG Development and information sheets on the three properties toured are included as Exhibit D.

The following table outlines the development regulations of the existing and proposed districts. In addition, Zoning Description Sheets that outline permitted uses in the B-4, R-5 and R-6 districts can be found in Exhibit E. A rezoning to the B-4 District would also allow for a variety of commercial uses to be included in the commercial component of the proposed mixed-use development.

Zoning District	Minimu m Lot Size (In square feet)	Minimum or Average Lot Width (In feet)	Maximum Height of Principal Structure (In feet)	Maximum FAR	Minimum OSR	Requir Feet)	ed Yar	ds (In
		1				Front	Side	Rear
R-5 (Existing) (3 lots, 26,951 sqft)	6,000	60	35	0.90	0.35	15	5	5
R-6 (Existing) (2 lots, 9,216 sqft)	6,000	60	2x Setback from Street Centerline	1.40	0.35	15	5	10
B-4 (Proposed)	2,000	20	none	9.00	none	0-15*	0**	0**
	*The required front yard at this site will range from 0 to 15 feet, depending on the zoning of the adjacent lots. **Side and Rear yards are required based on building height (for residential uses only).							

Under the existing zoning, the R-5 lots could contain a building up to 35 feet tall. The maximum height for the R-6 lots is twice the building setback from the centerline of the street (up to 90 feet in this location). Based on the maximum Floor Area Ratio, a development of 38,960 square feet would be allowed on the subject properties (east of the alley) under the current zoning. These development regulations would not allow the proposed project to be constructed.

The La Salle Criteria

In the case of La Salle National Bank v. County of Cook (the "La Salle" case), the Illinois Supreme Court developed a list of factors that are paramount in evaluating the legal validity of a zoning classification for a particular property. Each of these factors will be discussed as they pertain to a comparison of the existing zoning with that proposed by the Zoning Administrator.

1. The existing land uses and zoning of the nearby property.

This factor relates to the degree to which the existing and proposed zoning districts are compatible with existing land uses and land use regulations in the immediate area.

The surrounding properties are zoned for central business and medium-high density residential uses. The existing R-5 and R-6 districts allow for moderately dense multi-family residential uses. The majority of the surrounding properties are vacant or used for parking. The proposed B-4 district would match the adjacent property to the west, and would be generally compatible with the other surrounding properties. Nearby properties to the north, east, and south are separated from the subject site by a public street. There are three single-family homes, zoned R-5, across the street from the portion of the subject property currently zoned R-6. The B-4 district is generally compatible with these properties, as it takes on the same required front yard of adjacent properties, and has requirements for additional side and rear yards in proportion to height above what is allowed in the R-5 district.

2. The extent to which property values are diminished by the restrictions of the ordinance.

This is the difference in the value of the property as R-5, Medium-High Density Multiple-Family Residential and R-6, High Density Multiple-Family Residential compared to the value it would have if it were rezoned to B-4, Central Business.

A suitable zoning district is required to enable the development of the subject properties as envisioned by the Downtown Plan and by the prospective developers who are interested in building on the property. With this in mind, the property values of the subject properties would increase following rezoning and eventual redevelopment of the site. The anticipated quality and aesthetic appeal of the proposed redevelopment, along with a public engagement process to review design concepts, would help to minimize detrimental effects on surrounding properties and to yield an overall positive impact.

It should be noted that City Planning Division staff are not qualified as professional appraisers and that a professional appraiser has not been consulted regarding the impact of zoning on the value of the property. Therefore, any discussion pertaining to specific property values should be considered speculative.

3. The extent to which the ordinance promotes the health, safety, morals or general welfare of the public. (see No. 4 below)

4. The relative gain to the public as compared to the hardship imposed on the individual property owner.

The questions here apply to the current zoning restrictions: do the restrictions promote the public welfare in some significant way so as to offset any hardship imposed on the property owner by the restrictions?

The proposed zoning would not harm the health, safety, morals, or general welfare of the public. It would allow for the achievement of one of the City's key redevelopment priorities through construction of an infill, mixed-use building within walking distance of Downtown Urbana's core, with access to bicycle lanes, MTD transit stops, restaurants, Market at the Square, and several grocery stores. Customer and resident parking is proposed to be located below-ground within the development, avoiding any on-street parking impacts on nearby residents. Missing sidewalks along Urbana Avenue and Elm Street would be installed as a part of the development, further enhancing walkability for nearby residents. The addition of as many as 300 new residents proximate to Urbana's central business district is also anticipated to create a substantial economic benefit for nearby businesses.

The existing zoning is inconsistent with the future land use called for in the Comprehensive Plan, which shows the site as Central Business. The existing zoning is also a barrier to achieving the catalytic, new infill construction that the City has proposed for this key redevelopment site as identified in the Downtown Plan. The proposed rezoning would allow for urban style mixed-use redevelopment consistent with the City's request for public-private partnership for the site, thereby benefiting both the public and the proposed future private property owner.

5. The suitability of the subject property for the zoned purposes.

The issue here is whether there are certain features of the property which favor the type and intensity of uses permitted in either the current or the proposed zoning district.

The property is located along a major corridor within Downtown Urbana, which would support a mix of commercial and residential uses. The subject property is currently vacant, and nearby residential uses are located across the streets from the site. The downtown location of the site, along with its vacant condition indicate that the site is suitable for development as mixed-use, which is called for in the Downtown Plan.

6. The length of time the property has been vacant as zoned, considered in the context of land development, in the area, in the vicinity of the subject property.

Another test of the validity of the current zoning district is whether it can be shown that the property has remained vacant for a significant period of time because of restrictions in that zoning district.

The properties to be rezoned have been vacant since the City acquired them in 2010 and cleared the land in anticipation of redevelopment.

Summary of Findings

- The Zoning Administrator filed a petition to amend the Urbana Zoning Map for 305 and 307 East Elm Street, 205 South Urbana Avenue, and 306 and 308 East Green Street from R-5, Medium High Density Multiple-Family Residential Zoning District and R-6, High Density Multiple-Family Residential Zoning District to B-4, Central Business Zoning District.
- 2. The subject property is generally located on the west side of Urbana Avenue between Elm Street and Green Street.
- 3. The 2005 Urbana Comprehensive Plan future land use map designates the future land use of the property as "Central Business," and the proposed rezoning is consistent with this future land use type.
- 4. The zoning change would facilitate the proposed redevelopment of this infill site in compliance with the Downtown Plan.
- 5. The proposed rezoning would generally conform to the LaSalle Criteria.
- 6. The subject property is appropriate for urban style, mixed use development due to its location along a major corridor in Downtown Urbana.
- 7. The B-4 zoning district has development standards and allowable uses that are compatible

with the B-4, R-5 and R-6 zoned properties which are adjacent to the subject parcels.

Options

The Urbana City Council has the following options regarding Plan Case 2268-M-16:

- 1. Approve the rezoning request as presented herein; or
- 2. Deny the requested rezoning.

Recommendation

At their February 18, 2016 meeting, the Urbana Plan Commission voted eight ayes to zero nays to forward Case No. 2268-M-16 to the City Council with a recommendation to **APPROVE** the proposed Zoning Map Amendment. Staff concurs with this recommendation.

Prepared By:

Jeff Engstrom, AICP

Planner II

Attachments: Exhibit A: Location and Existing Land Use Map Exhibit B: Existing Zoning Map Exhibit C: Future Land Use Map Exhibit D: Proposed development Outline and Profiles of Similar Developments from TWG Exhibit E: Zoning Description Sheets for R-5, R-6, and B-4 Districts Exhibit F: Draft minutes and correspondence from the February 18, 2016 Plan Commission Meeting

cc: City of Urbana Zoning Administrator J.B. Curry, TWG Development, LLC

ORDINANCE NO. 2016-03-016

AN ORDINANCE AMENDING THE ZONING MAP OF THE CITY OF URBANA, ILLINOIS (To rezone 5 parcels from R-5, Medium High Density Multiple Family Residential and R-6, High Density Multiple Family Residential to B-4, Central Business Zoning District - Plan Case No. 2268-M-16 / 305 & 307 East Elm Street, 205 South Urbana Avenue, and 306 & 308 East Green Street)

WHEREAS, The Zoning Administrator has petitioned the City of Urbana to amend the Urbana Zoning Map to rezone five parcels together comprising 0.83 acres, and located at 306 & 308 East Green Street from R-5, Medium High Density Multiple Family Residential and R-6, High Density Multiple Family Residential to B-4, Central Business Zoning District; and

WHEREAS, after due publication, a public hearing was held by the Urbana Plan Commission on February 18, 2016 concerning the petition filed in Plan Case No. 2268-M-16; and

WHEREAS, the 2005 Urbana Comprehensive Plan future land use map designates the future land use of these properties as "Central Business"; and

WHEREAS, the 2012 Urbana Downtown Plan designates these properties as a key redevelopment site; and

WHEREAS, the subject property was the topic of a request for proposals released by the City in 2015, and TWG Development, LLC. was selected to develop an urban-style, mixed-use development on the subject property; and

WHEREAS, the proposed rezoning generally conforms to the La Salle case

criteria, as the proposed use is appropriate to the surrounding area and the B-4 Zoning District, and is appropriate due to its location in Downtown Urbana, along Vine Street, with access to transit; and

WHEREAS, the Urbana Plan Commission voted 8 ayes and 0 nays to forward the case to the Urbana City Council with a recommendation of approval of the request to rezone the property herein described below from R-5, Medium High Density Multiple Family Residential and R-6, High Density Multiple Family Residential to B-4, Central Business Zoning District; and

WHEREAS, the findings of the Plan Commission indicate that approval of the rezoning request would promote the general health, safety, morals, and general welfare of the public.

NOW, THEREFORE, BE IT ORDAINED BY THE CITY COUNCIL OF THE CITY OF URBANA, ILLINOIS, as follows:

<u>Section 1.</u> The Official Zoning Map of Urbana, Illinois, is herewith and hereby amended to change the zoning classification of the following described properties from R-5, Medium High Density Multiple-Family Residential to B-4, Central Business Zoning District.

The subject properties are more accurately described as follows: LEGAL DESCRIPTION:

Lots 10, 14 and 15 of William T. Webber's Subdivision of Outlots 5, 6, and 7 to the Town, now City of Urbana, as per plat recorded in Deed Record "A" at page 357, in Champaign County, Illinois. Commonly known as: 305 East Elm Street, and 306 and 308 East Green Street PINs: 91-21-17-233-002, 91-21-17-233-006, 91-21-17-233-007. <u>Section 2.</u> The Official Zoning Map of Urbana, Illinois, is herewith and hereby amended to change the zoning classification of the following described properties from R-6, High Density Multiple-Family Residential to B-4, Central Business Zoning District.

The subject properties are more accurately described as follows: LEGAL DESCRIPTION:

Lot 11 of William T. Webber's Subdivision of Outlots 5, 6, and 7 to the Town, now City of Urbana, as per plat recorded in Deed Record "A" at page 357, in Champaign County, Illinois. Commonly known as: 307 East Elm Street and 205 South Urbana Avenue

PINs: 91-21-17-233-003, 91-21-17-233-004.

<u>Section 3.</u> The City Clerk is directed to publish this Ordinance in pamphlet form by authority of the corporate authorities. This Ordinance shall be in full force and effect from and after its passage and publication in accordance with the terms of Chapter 65, Section 1-2-4 of the Illinois Compiled Statutes (65 ILCS 5/1-2-4). PASSED by the City Council this _____ day of _____, ____,

AYES:

NAYS:

ABSTAINS:

Phyllis D. Clark, City Clerk

APPROVED by the Mayor this _____ day of _____, ____.

Laurel Lunt Prussing, Mayor

CERTIFICATE OF PUBLICATION IN PAMPHLET FORM

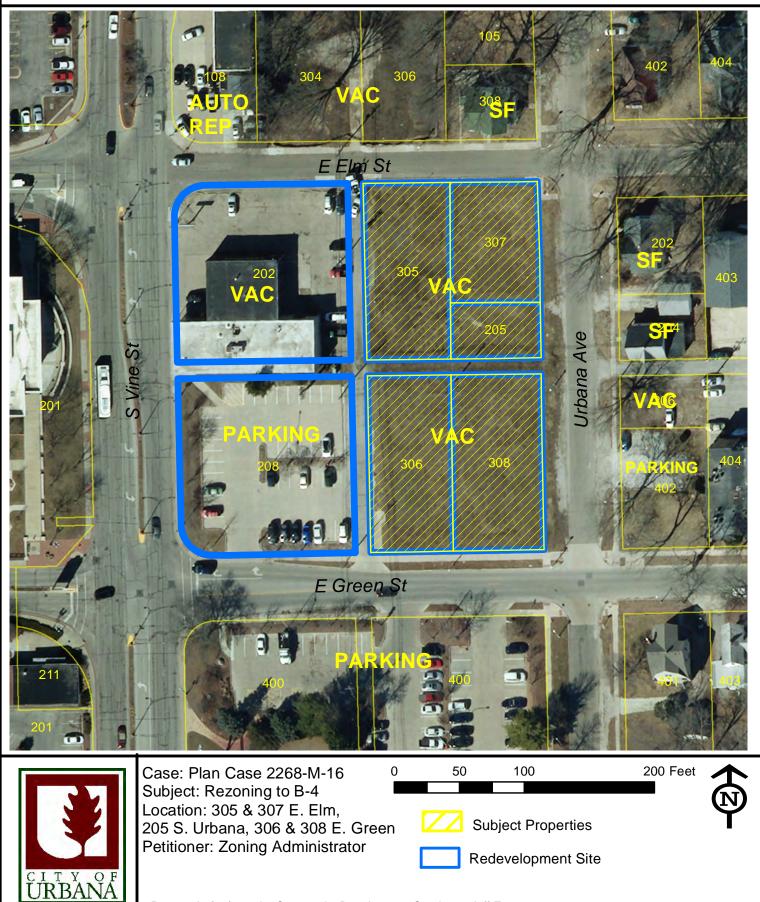
I, Phyllis D. Clark, certify that I am the duly elected and acting Municipal Clerk of the City of Urbana, Champaign County, Illinois. I certify that on the _____ day of ______, ____, the corporate authorities of the City of Urbana passed and approved Ordinance No. ______, entitled: "AN ORDINANCE AMENDING THE ZONING MAP OF THE CITY OF URBANA, ILLINOIS (To rezone 5 parcels from R-5, Medium High Density Multiple Family Residential and R-6, High Density Multiple Family Residential to B-4, Central Business Zoning District - Plan Case No. 2268-M-16 / 305 & 307 East Elm Street, 205 South Urbana Avenue, and 306 & 308 East Green Street)" which provided by its terms that it should be published in pamphlet form. The pamphlet form of Ordinance No. ______ was prepared, and a copy of such Ordinance was posted in the Urbana City Building commencing on the ______ day of ______, ____, and continuing for at least ten (10) days thereafter. Copies of such Ordinance were also available for public inspection upon request at the Office of the City Clerk.

DATED at Urbana, Illinois, this _____ day of _____, ____

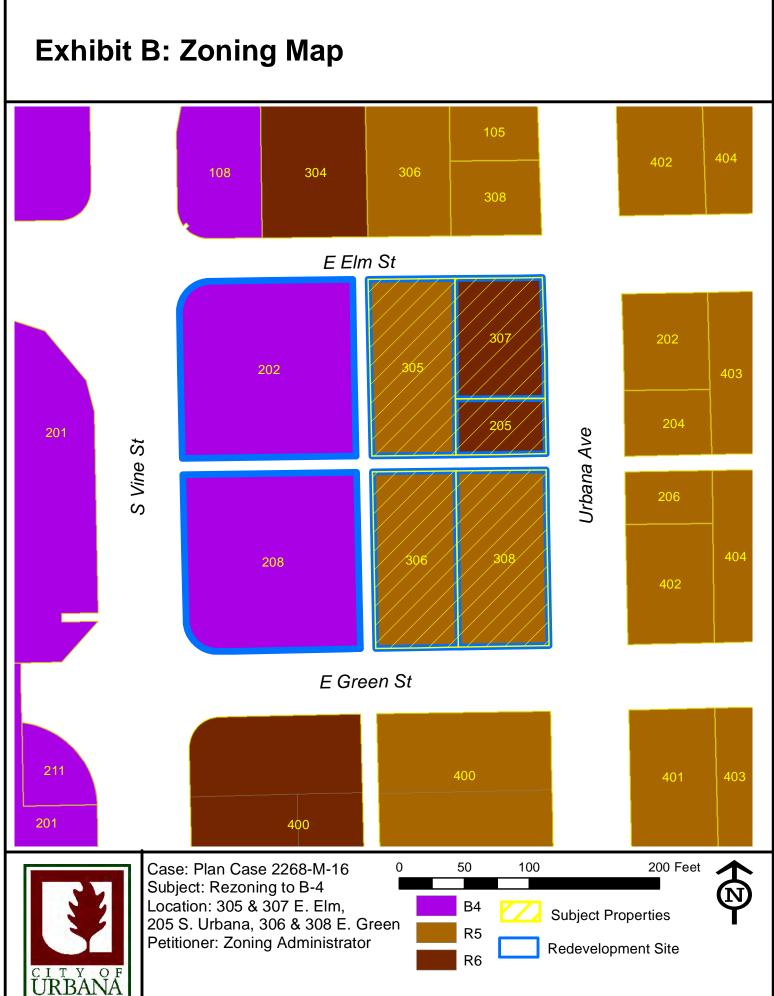
(SEAL)

Phyllis D. Clark, City Clerk

Exhibit A: Location and Existing Land Use

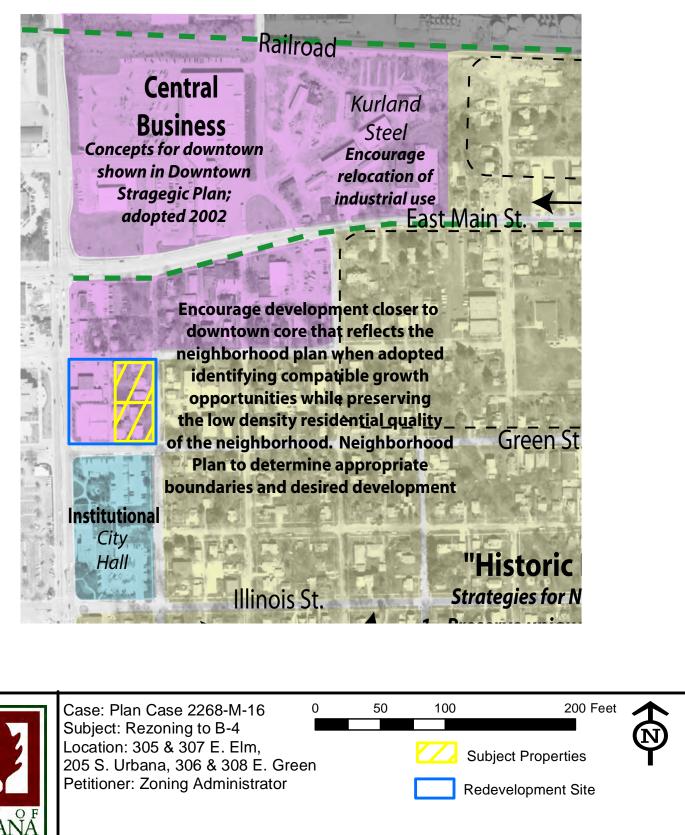


Prepared 2/11/2016 by Community Development Services - Jeff Engstrom



Prepared 2/11/2016 by Community Development Services - Jeff Engstrom

Exhibit C: Future Land Use Map



Prepared 2/11/2016 by Community Development Services - Jeff Engstrom

TWG Development, LLC 333 N. Pennsylvania St., Suite 100 Indianapolis, IN 46204 T 317.264.1833 www.twgdev.com



FEBRUARY 9, 2016

Jeff Engstrom, AICP Planner II, City of Urbana 400 S. Vine Street Urbana, Illinois 61801 jmengstrom@urbanaillinois.us (217) 384-2440

RE: Rezoning of 200 South Vine Street

Dear Jeff,

As you know, TWG Development ("TWG") has been working with the City of Urbana in the preliminary stages of development for a proposed multi-family, mixed use project at 200 S. Vine Street. As requested, I am including information in this letter regarding the proposed project, along with additional information on TWG. Currently, the proposed project on the 1.76 acre site includes the following:

- 198 luxury apartment units
- 100% market rate rent
- 5,000 sf commercial space, with outdoor seating along Vine Street
- 4,500 sf lobby, leasing office, and amenity space, including a fitness center, coffee bar, and lounge area
- Approximately 200 underground parking spaces
 - o Expected entrance to the underground parking along S. Urbana Avenue
- Approximate height of 45-50' from at-grade Vine Street (above the underground garage), consistent throughout entire structure
- Interior courtyard space
- Key fob security access into the building
- Approximate floorplate square footages include:
 - o 70,500 sf Underground garage
 - o 48,170 sf 1st floor
 - o 50,620 sf $2^{nd} 4^{th}$ floors

I look forward to further discussing this proposed project with the Planning Commission and please contact me with any questions that arise.

Sincerely,

J.B. Curry | VP of Market Rate Development TWG Development, LLC 333 N. Pennsylvania St., Suite 100 Indianapolis, IN 46204

O 317.653.3083 C 317.864.6349 E jcurry@twgdev.com



TWG brings over twenty-five years of experience to the development and finance of real estate transactions. The company was built on a foundation of providing quality projects utilizing creative financing solutions to lower occupancy costs for tenants regardless of product type. Based in Indianapolis, TWG is also heavily committed to reinvesting in the downtown core of Midwestern cities and bringing people back to downtown areas. TWG currently has projects in Indiana, and is planning to expand to other Midwestern states in the near future.

Our development teams' extensive experience makes it possible for us to see a development from concept to lease-up. Our team allows us to navigate the complex development process and find creative ways to finance affordable housing projects, projects funded with tax exempt bonds and/or market rate housing.

MIXED-USE URBAN DEVELOPMENT

TWG is currently developing four mixeduse projects in urban settings. The projects are located in Indianapolis and Des Moines totaling \$111 million. These developments have included new construction as well as historic renovations of existing buildings.

MARKET RATE HOUSING

TWG is heavily invested in market rate housing in several urban areas including Indianapolis and Des Moines. To date TWG has developed over 800 market rate apartments.

TAX EXEMPT BOND FINANCING

Company principals have financed several developments utilizing tax-exempt bond financing. The State of Indiana issues private activity bonds through the Indiana Finance Authority and the proceeds are utilized by TWG to construct housing developments. TWG has creatively used TIF financing as a tool to make difficult urban development projects viable.

HISTORIC REHABILITATIONS

TWG specializes in historic renovations. We have compelted seven historic developments, successfully bringing life back to historic buildings.

AFFORDABLE HOUSING

TWG started our business with two affordable housing projects in 2007. From the beginning, we have been committed to working with local cities, state agencies, neighborhood groups and non-profit organizations to deliver the highest quality of affordable housing to those in need.



PULLIAM SQUARE PHASE I Indianapolis, IN

DESCRIPTION: Pulliam Square Phase I is a 145 unit luxury apartment and townhouse development in downtown Indianapolis. This project is the first phase of the redevelopment of the Indianapolis Star site. The project will have 16,578 square feet of retail space on the first floor, a dog park, garage parking for tenants and includes the redesign of Talbot Street into a pedestrian walkway.

PROJECT TYPE: Multifamily

ROLE: Developer, Property Manager and General Contractor

OWNER: TWG Development, LLC

ARCHITECT: Browning Day Mullins Dierdorf Architects

TOTAL CONSTRUCTION COST: \$17,500,000

PROJECTIONS: Project completion April 2015





PULLIAM SQUARE PHASE II Indianapolis, IN

DESCRIPTION: Pulliam Square Phase II is a 335 unit, 9 story luxury apartment development. The units will have unmatched views of the city and University Park, as well as the finest amenity package and features available in the downtown Indianapolis market. When combined with Phase I the project includes a total of 480 apartments, a 525 space parking garage and 21,100 s.f. of retail space. The property encompasses an entire city clock once occupied by the Indianapolis Star. The project features top of the market interior finishes as well as resort style community amenities designed to cater to residents every need. The infill location of Pulliam Square appeals to those looking for convenient access to all Indianapolis's major employment centers while maintaining a presence along Mass Avenue, one of Indianapolis' most desirable neighborhoods.

PROJECT TYPE: Multifamily

ROLE: Developer, Property Manager and General Contractor **OWNER:** TWG Development, LLC

.....,,

ARCHITECT: Browning Day Dierdorf Architects

TOTAL CONSTRUCTION COST: \$45,000,000

PROJECTIONS: Project Completion 2016





LOCKERBIE LOFTS Indianapolis, IN

DESCRIPTION: Lockerbie Lofts is a four-story, 215-unit, urban in-fill multifamily project with 7,800 s.f. of ground floor retail space over a 244-space, below-grade parking garage. The project is located in the heart of the Mass. Avenue Arts District and adjacent to the historic Lockerbie neighborhood, in downtown Indianapolis. Unit features include nine foot ceilings, balconies, walk-in closets, granite countertops, stainless steel appliances and in-unit washer/dryers. Project amenities include a pool, sun deck, community patio, fitness center, dog wash area, Wi-Fi equipped lounge, community room, bike storage, outdoor courtyard and on-site retail.

PROJECT TYPE: Multifamily

ROLE: Developer, Property Manager and General Contractor

OWNER: TWG Development, LLC

ARCHITECT: DkGr Architects

TOTAL CONSTRUCTION COST: \$26,000,000

PROJECTIONS: Project Completion January 2016



333 N. Pennsylvania St., Suite 100 | Indianapolis, IN 46204 | 317-264-1833 | twgdev.com





THE HISTORIC PENN STREET TOWER Indianapolis, IN

DESCRIPTION: The Historic Penn Street Tower development is the revitalization of a 15-story downtown Indianapolis landmark. Currently known as the Consolidated building, the development will rehabilitate the historic building built in 1909 that has been vacant for almost 20 years. Inside the historic building will be 98 modern apartments designed to highlight the historic features of the building including high ceilings and exposed columns. In addition, the adjacent "annex" building is being redeveloped as a Home 2 Stay Hilton Hotel by Good Hospitality in conjunction with TWG. When complete, the development will have both market rate units and units rented at the 60% AMI level, and commercial retail space on the first floor.

PROJECT TYPE: Multi-family project utilizing tax credits, historic tax credits and tax-exempt bond financing


ROLE: Developer, Management Agent, General Contractor

OWNER:

General Partner: TWG Development, LLC Limited Partner: BMO Harris Bank Placement Agent: Regions Bank

ARCHITECT: Browning Day Dierdorf Architects

PROJECTIONS: Project completion April 2015





B-4 – CENTRAL BUSINESS ZONING DISTRICT

ZONING DESCRIPTION SHEET

According to Section IV-2 of the Zoning Ordinance, the purpose and intent of the B-4 Zoning District is as follows:

"The *B-4, Central Business District* is intended to provide an area for the focus of the city, in which the full range of commercial and business uses may locate in a limited area of high intensity uses, with the appropriate forms of physical development at a high density."

Following is a list of the Permitted Uses, Special Uses, Planned Unit Development Uses and Conditional Uses in the B-4 District. Permitted Uses are allowed by right. Special Uses and Planned Unit Development Uses must be approved by the City Council. Conditional Uses must be approved by the Zoning Board of Appeals.

PERMITTED USES:

<u>Agriculture</u>

Garden Shop Plant Nursery or Greenhouse

Business - Adult Entertainment

Adult Entertainment Uses

Business - Food Sales and Services

Bakery (Less than 2,500 square feet) Café or Deli Confectionery Store Convenience Store Fast-Food Restaurant Liquor Store Meat and Fish Market Restaurant Supermarket or Grocery Store Tavern or Night Club

Business - Miscellaneous

Auction Sales (Non-Animal) Contractor Shop and Show Room (Carpentry, Electrical, Exterminating, Upholstery, Sign Painting, and Other Home Improvement Shops) Lawn Care and Landscaping Service Mail Order Business (10,000 square feet of gross floor area or less) Radio or TV Studio

Business - Transportation Motor Bus Station

Business - Vehicular Sales and Service Automobile Accessories (New)

Business - Personal Services

Ambulance Service Barber/ Beauty Shop Dry Cleaning or Laundry Establishment Health Club/ Fitness Laundry and/or Dry Cleaning Pick-up Massage Therapist Medical Carrier Service Mortuary Pet Care/ Grooming Self-Service Laundry Shoe Repair Shop Tailor and Pressing Shop

Business - Professional and Financial Services

Bank/ Savings And Loan Association Check Cashing Service Copy and Printing Service Packaging/ Mailing Services Professional and Business Office Vocational, Trade or Business School

Business - Recreation

Athletic Training Facility Bait Sales Bowling Alley Dancing School Lodge or Private Club Outdoor Commercial Recreation Enterprise (*Except Amusement Park*) Pool Hall Private Indoor Recreational Development Theater, Indoor

PERMITTED USES CONTINUED:

Business - Retail Trade

Antique or Used Furniture Sales and Service Appliance Sales and Service Art and Craft Store and/or Studio **Bicycle Sales and Service** Building Material Sales (All Indoors Excluding Concrete or Asphalt Mixing) **Clothing Store Department Store** Drugstore **Electronic Sales and Services** Florist Hardware Store Heating, Ventilating, Air Conditioning Sales and Service Jewelry Store Monument Sales (Excludes Stone Cutting) Music Store Office Supplies/ Equipment Sales and Service Pawn or Consignment Shop Pet Store Photographic Studio and Equipment Sales and Service Shoe Store Sporting Goods Stationery, Gifts or Art Supplies Tobacconist Variety Store Video Store All Other Retail Stores

Public and Quasi-Public

Church, Temple or Mosque Electrical Substation Farmer's Market Institution of an Educational or Charitable Nature Library, Museum or Gallery Methadone Treatment Facility Municipal or Government Building Park Police or Fire Station Principle Use Parking Garage or Lot University/ College Utility Provider

<u>Residential</u>

Bed and Breakfast Inn Bed and Breakfast, Owner Occupied Boarding or Rooming House Dwelling, Community Living Facility, Category II and Category III Dwelling, Home for Adjustment Dwelling, Loft Dwelling, Multi-family Dwelling, Multi-family Dwelling, Multiple-Unit Common-Lot-Line Hotel or Motel

SPECIAL USES:

<u>Business - Miscellaneous</u> Shopping Center – Convenience Shopping Center – General

Public and Quasi-Public

Correctional Institution or Facility Elementary, Junior High School or Senior High School Hospital or Clinic Radio or Television Tower and Station

PLANNED UNIT DEVELOPMENT USES:

Business - Miscellaneous

Commercial Plan Unit Development Mixed-Use Plan Unit Development

CONDITIONAL USES:

<u>Agriculture</u> Feed and Grain (Sales Only)

Business – Miscellaneous

Day Care Facility (Non-Home Based) Wholesale Business <u>Business – Transportation</u> Taxi Service

Business – Vehicular Sales and Service Automobile/Truck Repair Gasoline Station

CONDITIONAL USES CONTINUED:

Public and Quasi-Public

Nonprofit or Governmental, Educational and Research Agencies

Residential

Assisted Living Facility Dormitory Nursing Home

<u>Industrial</u>

Bookbinding

Confectionery Products Manufacturing and Packaging
Electronics and Related Accessories - Applied Research and Limited Manufacturing
Engineering, Laboratory, Scientific and Research Instruments Manufacturing
Manufacturing and Processing of Athletic Equipment and Related Products
Motion Picture Production Studio
Printing and Publishing Plants for Newspapers, Periodicals, Books, Stationery and Commercial Printing
Signs and Advertising Display Manufacturing
Surgical, Medical, Dental and Mortuary Instruments and Supplies Manufacturing

DEVELOPMENT REGULATIONS IN THE B-4 DISTRICT

ZONE	MIN LOT SIZE (square feet)	MIN AVERAGE WIDTH (in feet)	MAX HEIGHT (in feet)	MAX FAR	MIN OSR	MIN FRONT YARD (in feet)	MIN SIDE YARD (in feet)	MIN REAR YARD (in feet)
В-4	2,000	20	None ³	9.00	None	None	None	None

FAR= FLOOR AREA RATIO OSR= OPEN SPACE RATIO

Footnote³ – In the AG, CRE, B-1, B-2, MOR and IN-1 Zoning Districts, and for residential uses in the B-3 and B-4 Districts, if the height of a building two stories or exceeds 25 feet, the minimum side and rear yards shall be increased as specified in Section VI-5.F.3 and Section VI-5.G.1, respectively. In the AG and CRE Districts, the maximum height specified in Table VI-3 shall not apply to farm buildings. However, the increased setbacks required in conjunction with additional height, as specified in Section VI-5, shall be required for all non-farm buildings.

For more information on zoning in the City of Urbana call or visit: **City of Urbana Community Development Services Department** 400 South Vine Street, Urbana, Illinois 61801 (217) 384-2440 phone or (217) 384-2367 fax <u>www.urbanaillinois.us</u>



R-5 – MEDIUM HIGH DENSITY MULTIPLE FAMILY RESIDENTIAL ZONING DISTRICT

ZONING DESCRIPTION SHEET

According to Section IV-2 of the Zoning Ordinance, the purpose and intent of the R-5 Zoning District is as follows:

"The *R-5, Medium High Density Multiple-Family Residential District* is intended to provide areas for multiple-family dwellings at densities ranging up to medium high."

The following is a list of the Permitted Uses, Special Uses, Planned Unit Development Uses and Conditional Uses in the R-5 District. Permitted Uses are allowed by right. Special Uses and Planned Unit Development Uses must be approved by the City Council. Conditional Uses must be approved by the Zoning Board of Appeals.

PERMITTED USES:

<u>Agriculture</u> Agriculture, Cropping

Business - Recreation

Country Club or Golf Course Lodge or Private Club

Public and Quasi-Public

Church, Temple or Mosque Elementary, Junior High School or Senior High School Institution of an Educational or Charitable Nature Library, Museum or Gallery Municipal or Government Building Park

<u>Residential</u>

Assisted Living Facility Boarding or Rooming House Dormitory Dwelling, Community Living Facility, Category I, Category II and Category III Dwelling, Duplex Dwelling, Duplex (*Extended Occupancy*) Dwelling, Home for Adjustment Dwelling, Multifamily Dwelling, Multifamily Dwelling, Single Family Dwelling, Single Family Dwelling, Single Family (*Extended Occupancy*) Dwelling, Two-Unit Common-Lot-Line Nursing Home

SPECIAL USES:

Public and Quasi-Public

Hospital or Clinic Methadone Treatment Facility Police or Fire Station Principal Use Parking Garage or Lot

PLANNED UNIT DEVELOPMENT USES:

<u>Business – Miscellaneous</u> Mixed-Use Planned Unit Development

CONDITIONAL USES:

<u>Agriculture</u> Artificial Lake of One (1) or More Acres

<u>Business – Miscellaneous</u> Day Care Facility (Non-Home Based) Residential Residential PUD

<u>Business – Personal Services</u> Mortuary

Business – Professional and Financial Services Professional and Business Office

CONDITIONAL USES CONTINUED:

Public and Quasi-Public

Electrical Substation

Residential

Bed and Breakfast, Owner Occupied

DEVELOPMENT REGULATIONS IN THE R-5 DISTRICT

ZONE	MIN LOT SIZE (square feet)	MIN AVERAGE WIDTH (in feet)	MAX HEIGHT (in feet)	MAX FAR	MIN OSR	MIN FRONT YARD (in feet)	MIN SIDE YARD (in feet)	MIN REAR YARD (in feet)
R-5	6,000	60	35	0.90	0.30	15 ⁹	5	5

FAR= FLOOR AREA RATIO OSR= OPEN SPACE RATIO

Footnote⁹ – In the R-1 District, the required front yard shall be the average depth of the existing buildings on the same block face, or 25 feet, whichever is greater, but no more than 60 feet, as required in Sec. VI-5.D.1. In the R-2, R-3, R-4, R-5, R-7, and MOR Districts, the required front yard shall be the average depth of the existing buildings on the same block face (including the subject property), or 15 feet, whichever is greater, but no more than 25 feet, as required in Sec. VI-5.D.1. (Ord. No. 9596-58, 11-20-95)(Ord. No. 9697-154) (Ord. No. 2001-03-018, 03-05-01)

For more information on zoning in the City of Urbana call or visit: **City of Urbana Community Development Services Department** 400 South Vine Street, Urbana, Illinois 61801 (217) 384-2440 phone / (217) 384-2367 fax <u>www.urbanaillinois.us</u>



R-6 – HIGH DENSITY MULTIPLE FAMILY RESIDENTIAL ZONING DISTRICT

ZONING DESCRIPTION SHEET

According to Section IV-2 of the Zoning Ordinance, the purpose and intent of the R-6 Zoning District is as follows:

"The *R-6, High Density Multiple-Family Residential District* is intended to provide areas for multiple-family dwellings at densities ranging up to high."

The following is a list of the Permitted Uses, Special Uses, Planned Unit Development Uses and Conditional Uses in the R-6 District. Permitted Uses are allowed by right. Special Uses and Planned Unit Development Uses must be approved by the City Council. Conditional Uses must be approved by the Zoning Board of Appeals.

PERMITTED USES:

<u>Agriculture</u> Agriculture, Cropping

Business - Recreation

Country Club or Golf Course Lodge or Private Club

Public and Quasi-Public

Church, Temple or Mosque Elementary, Junior High School or Senior High School Institution of an Educational or Charitable Nature Library, Museum or Gallery Methadone Treatment Facility Municipal or Government Building Park

SPECIAL USES:

Public and Quasi-Public

Hospital or Clinic Police or Fire Station Principal Use Parking Garage or Lot

PLANNED UNIT DEVELOPMENT USES:

<u>Business – Miscellaneous</u> Mixed-Use Planned Unit Development

CONDITIONAL USES:

<u>Agriculture</u> Artificial Lake of One (1) or More Acres

<u>Business – Miscellaneous</u> Day Care Facility (Non-Home Based)

<u>Business – Personal Services</u> Mortuary

R-6 Zoning District Description Sheet

<u>Residential</u>

Assisted Living Facility Boarding or Rooming House Dormitory Dwelling, Community Living Facility, Category I, Category II and Category III Dwelling, Duplex Dwelling, Duplex (*Extended Occupancy*) Dwelling, Home for Adjustment Dwelling, Multifamily Dwelling, Multifamily Dwelling, Single Family Dwelling, Single Family Dwelling, Single Family (*Extended Occupancy*) Dwelling, Two-Unit Common-Lot-Line Nursing Home

Residential Residential Planned Unit Development

<u>Business – Professional and Financial Services</u> Professional and Business Office

Public and Quasi-Public Electrical Substation

<u>Residential</u> Bed and Breakfast, Owner Occupied

Revised June, 2014

DEVELOPMENT REGULATIONS IN THE R-6 DISTRICT

ZONE	MIN LOT SIZE (square feet)	MIN AVERAGE WIDTH (in feet)	MAX HEIGHT (in feet)	MAX FAR	MIN OSR	MIN FRONT YARD (in feet)	MIN SIDE YARD (in feet)	MIN REAR YARD (in feet)
R-6	6,000	60	See Note ¹⁵	1.40	0.25	15	5	10

FAR= FLOOR AREA RATIO OSR= OPEN SPACE RATIO

 $Footnote^{15}$ – In the R-6 and R-6B Districts, the maximum height is twice the distance from the street centerline to the face of the building.

For more information on zoning in the City of Urbana call or visit: **City of Urbana Community Development Services Department** 400 South Vine Street, Urbana, Illinois 61801 (217) 384-2440 phone / (217) 384-2367 fax <u>www.urbanaillinois.us</u>

MINUTES OF A REGULAR MEETING

URBANA I	PLAN COMMIS	SSION DRAFT						
DATE:	February 18, 2	016						
TIME:	7:30 P.M.							
PLACE:	ACE: Urbana City Building Council Chambers 400 South Vine Street Urbana, IL 61801							
MEMBER	S PRESENT:	Barry Ackerson, Maria Byndom, Andrew Fell, Lew Hopkins, Dannie Otto, Christopher Stohr, David Trail, Daniel Turner						
MEMBER	S EXCUSED:	Tyler Fitch						
STAFF PR	ESENT:	Lorrie Pearson, Planning Manager; Jeff Engstrom, Planner II; Kevin Garcia, Planner II; Christopher Marx, Planner I; Teri Andel, Administrative Assistant II; Brandon Boys, Economic Development Manager; Craig Shonkwiler, Assistant City Engineer						
OTHERS I	PRESENT:	Rita Black, J.B. Curry, Laura Huth, Gabe Lewis, Margaret Miller, Dennis Roberts, Nancy Uchtmann, Jeff Yockey						

COMMUNICATIONS

Regarding Plan Case No. 2268-M-16

• Email from Laura Huth

NEW PUBLIC HEARINGS

Plan Case No. 2268-M-16: A request by the Urbana Zoning Administrator to rezone 305 and 307 East Elm Street, 205 South Urbana Avenue, and 306 and 308 East Green Street from R-5, Medium High Density Multiple-Family Residential Zoning District, to B-4, Central Business Zoning District.

Acting Chair Hopkins opened the case. He reviewed the procedure for a public hearing. Jeff Engstrom, Planner II, presented this case to the Plan Commission. He began by explaining the purpose of the proposed rezoning request and by describing the subject properties noting the current zoning, current land uses and the future land use designations of each subject property as well as for the surrounding properties. He reviewed how the proposed zoning relates to the goals and objectives of the 2005 Comprehensive Plan and to the goals and strategies of the 2012 Downtown Urbana Plan. He discussed a preliminary idea for the construction of a mixed-use development on the subject block. He reviewed the development regulations in the B-4 Zoning District.

Mr. Engstrom introduced Brandon Boys, Economic Development Manager, to the Plan Commission. Mr. Boys outlined the process for redeveloping the proposed site and stated that the City of Urbana would need to create a new Tax Increment Financing (TIF) District.

Mr. Engstrom resumed his presentation by reviewing how the proposed rezoning pertained to the La Salle National Bank criteria. He read the options of the Plan Commission and presented City staff's recommendation for approval. He noted the email that City staff received from Laura Huth regarding the case.

Acting Chair Hopkins asked the Plan Commission members if they had any questions for City staff.

Mr. Hopkins questioned if the proposed rezoning request was the only item for the potential future development that would be brought to the Plan Commission for review. The creation of a potential new TIF District and a redevelopment agreement with a perspective developer would not be the purview of the Plan Commission, correct? Mr. Engstrom said that is correct.

Mr. Hopkins asked for clarification about the individual properties and the required front yard setbacks. Mr. Engstrom explained that once the individual properties are all rezoned to B-4, the entire block would be considered one zoning lot because the Zoning Ordinance allows adjacent properties with the same zoning to be combined if under the same ownership without being replatted. Once the individual properties are combined into one zoning lot, there would be four front yards. According to the Section VI-5.C of the Urbana Zoning Ordinance, any yard in the B-1, B-2, B-3, B-4, B-4E, IN-1 and IN-2 District that adjoins, abuts, or is situated across a dedicated right-of-way of 100 feet or less in width the R-1, R-2, R-3, R-4, R-5, R-6, R-6B or R-7 District shall be the same as that required in the latter District.

Mr. Hopkins wondered if the alley on the block would be vacated. Mr. Engstrom replied yes.

Mr. Hopkins pointed out that Urbana Avenue is currently unimproved. He wondered if it was listed in the Capital Improvement Plan. Craig Shonkwiler, Assistant City Engineer, stated that it is not currently in the five-year CIP. However, they have talked about potentially making improvements to Urbana Avenue as a TIF project in conjunction with the redevelopment of the block.

Mr. Fell inquired if the intent of rezoning to B-4 was to allow a developer to build by right rather than requiring a Planned Unit Development (PUD). Mr. Engstrom said yes. Mr. Fell asked if it was to streamline the development process and avoid a few public hearings. Ms. Pearson replied that the 2005 Comprehensive Plan envisioned developing this block with something that was consistent with the B-4 Zoning District.

Mr. Stohr expressed concern with the underground parking. He asked what depth the storm sewer is for this area. Mr. Engstrom stated that he was not sure but that the developer would have a professional engineer who would make the parking work.

Mr. Trail inquired about the parking requirements for the potential 198-unit building. Mr. Engstrom stated that there are no required parking spaces in the B-4 Zoning District.

Mr. Trail questioned how wide the sidewalks would be for a development like this. Mr. Engstrom answered by saying that the development had not been designed as of yet. The minimum required width of a sidewalk pavement is five feet.

Mr. Stohr asked if there was a traffic plan to accommodate increased traffic from the potential development. Mr. Engstrom noted that they were not that far in the process of redeveloping the block, so he was unsure if there were any plans to improve the infrastructure at this time.

Mr. Trail questioned if the entrance/access to the proposed block would be negotiable with regards to what street it is located on. Mr. Engstrom replied that everything was negotiable at this stage in the redevelopment process; however, the developer mentioned a possible entrance to the underground parking being along South Urbana Avenue due to the topography of the site.

Mr. Trail wondered if the City would make improvements to Vine Street to make it more pedestrian friendly. Mr. Engstrom said yes; however, no details have been worked out at this time.

With no further questions for City staff, Acting Chair Hopkins opened the hearing up for public input.

J. B. Curry, representative of TWG Development, approached the Plan Commission. He talked about the company. He explained the process they had followed in submitting a proposal for development. He talked about the company's ideas for a potential new development and stated that everything is negotiable at this point. Further questions pertaining to the potential new development were raised and some concerns were shared by the Plan Commission members.

Laura Huth approached the Plan Commission. She stated that she is enthused about the proposed rezoning and future development of the block. This was envisioned back when she sat on the City Council. The developer is open to talk to and share ideas and seems committed to our community. If the City does this project right, then we could see potentially see more projects happening in the future. So, she urged the Plan Commission members to vote in favor of the proposed rezoning.

Dennis Roberts approached the Plan Commission. He stated that he did not have an issue with rezoning the properties and the lots being combined into one zoning lot. He expressed his concerns for future development of the block including the following: erosion of residential neighborhood, setback requirements for all sides of the block, grass and tree plantings in setback areas, crosswalk on Vine Street at Green Street, quality of construction materials and review of site plans.

Margaret Miller approached the Plan Commission. She pointed out that the vacant lots on the block were once all full of single-family homes. She stated that the developer met with the neighborhood and although they have a lot of positive ideas about green space and setbacks, she still had concerns about there being no minimum open space requirements and setbacks. If the proposed lots are rezoned and something happens and for some reason TWG Development cannot build, then another developer might come in and not follow what TWG Development has said they would do.

With no further comments or questions from the audience, Acting Chair Hopkins closed the public input portion of the hearing. He, then, opened the hearing for Plan Commission discussion and/or motion(s).

Ms. Byndom questioned if the City would have any recourse if for some reason TWG Development could not develop the block. Ms. Pearson replied that the City of Urbana would still own the block. In order for anyone to develop on the block, it would require a public process.

Mr. Hopkins wondered at what point in the process ownership would transfer to the developer. Mr. Boys explained that ownership would occur after the execution of a redevelopment agreement. It is unlikely that the developer would not develop the property after taking ownership; development will be required in the agreement for the developer to maintain ownership. The deed would automatically revert back to the City in the event that the development could not proceed.

Mr. Otto moved that the Plan Commission forward Plan Case No. 2268-M-16 to the City Council with a recommendation for approval of the rezoning request as presented. Mr. Turner seconded the motion.

Mr. Trail expressed concern about the lack of commercial being proposed in the potential development, especially with it being a downtown development. Mr. Otto commented that if there were a stronger market for commercial, then the developer would surely devote more space for it. We cannot create the demand for commercial space in a rezoning request. He believed that the developer would be happier if there were more of a demand for commercial space, because it generally brings more money per square foot.

Mr. Hopkins wanted to emphasize on record the discussion because this would be the only opportunity for the Plan Commission to give input on the potential development project. He will vote in favor of the proposed rezoning, but very unhappy about doing so. The B-4 Zoning District is problematic because it has no height restriction and a 9.0 Floor Area Ratio (FAR). There could potentially be an 18-story building on half the site; however, he does not feel that this would happen because the City of Urbana owns the property and can negotiate with the developer. It is essential that the negotiated development agreement has the transfer of ownership contingent on the development actually being built.

The second issue is that a new TIF District should be designed in particular to improve Urbana Avenue from Main Street to Washington Street. A new TIF District should also include the improving pedestrian crossing of Vine Street to Lincoln Square.

A potential development of the block should be 4 stories, not 18. The setbacks should be appropriate to the surrounding neighborhood.

Mr. Stohr inquired what the actual setbacks would be. Mr. Engstrom stated that along most of East Elm Street, all of Urbana Avenue and all of East Green Street, the required setbacks would be 15 feet. There would be no setback required for along Vine Street.

Roll call was taken on the motion and was as follows:

Ms. Byndom	-	Yes	Mr. Fell	-	Yes
Mr. Hopkins	-	Yes	Mr. Otto	-	Yes
Mr. Stohr	-	Yes	Mr. Trail	-	Yes
Mr. Turner	-	Yes	Mr. Ackerson	-	Yes

The motion passed by unanimous vote. Mr. Engstrom noted that Plan Case No. 2268-M-16 would be forwarded to the City Council as recommended by the Urbana Plan Commission on March 7, 2016.

From: Laura Huth [mailto:laurahuth@dogoodconsulting.org]
Sent: Wednesday, February 17, 2016 11:42 AM
To: PLAN COMMISSION MEMBERS
Subject: TWG project at 200 S. Vine :: letter of support for project and rezoning

Good day Urbana Plan Commissioners:

I am writing in support of the proposed project at 200 S. Vine by TWG Development and the zoning request before the Commission. Let me be clear that I am writing as a private citizen and in no way have any ties whatsoever to the developer of this project, paid or otherwise.

As most of you know, I served on the city council representing the area this project is slated for. At that time, the homes that once stood on this block had long lost their luster – and in some cases even their livability. Dilapidated, dark, and in some cases abandoned, it came a time to mourn the loss while looking to the future.

Discussions about what would happen to this block and area actually began before my days on council. In my time, and since then, downtown and comprehensive planning discussions targeted this specific area for growth and opportunity – it was even labeled a "Key Redevelopment Site".

In my view, it took longer than it should have to finally have a full city block arranged to envision and execute our future, our vision. It took three attempts, but we now finally have a developer willing to enter into a bold public-private partnership to begin crafting the vision we had for that region so many years ago: a higher density mixed use development that transitions downtown to the Historic East Urbana area appropriately, and one that affords opportunities for living, working, and shopping.

This is an important infill development project for Urbana – and important addition to our downtown. It's also an important project that sits at the gateway between our commercial core and the old town neighborhood that sits just to its east.

This project represents an opportunity to infuse vital new blood into our downtown region, bringing important foot traffic (and wallets) to a commercial sector that still so badly needs it. This project represents an important opportunity to create critical new tax revenue for our struggling city – tax revenue that is a move in the right direction to diversify our tax base. This project represents a chance to form an important relationship with a developer: one that could have long-lasting and growing impacts on our city – if handled well. And this project, too, represents an opportunity to build a collaborative relationship between our community's need to grow and diversify revenues and one that needs to develop stronger relationships and confidences with both developers and its residents.

The rezoning request in front of you today creates a parcel of land that matches with the vision set out so many years ago, and one that is dictated by our vision of Future Land Use in the Comprehensive Plan. It calls for an urban style of development and architecture that emphasizes and capitalizes on multi-modal transit options (bike, bus, walking, and of course, cars).

There are details that I want to see emerge from this project certainly: I want to be sure the there is an affordability for tenants that allows for both a successful project as well as the diversity that our city is so proud of and that Historic East Urbana is known for. I'd also like to see a sensible approach to the ingress/egress of autos on the site: the entrance should both be easy to see and access from Vine and

keep traffic in the Historic neighborhood to the east at a minimum. An entrance off Green or Elm makes much more sense in both regards. Outdoor amenities like patios and landscaping and an overall visual aesthetic that pairs with Urbana's values is something we should strive for without compromising project success. In conversation with company executives, these are details they are open to embracing, and details that can come as we move forward with a partnership. And to do that, we need this rezoning.

And so, I write in support of the rezoning. I strongly support that we as a community move forward crafting this long-awaited partnership. Let's work with TWG to create a project that at once gives a nod to our historic values, but one that acknowledges that our sights must to set on the future. One that appropriately bridges the greener areas of the neighborhood with the more concrete ones of our downtown. One that invites people to live, work, and shop right here in Urbana, helping us collectively build a stronger, more diverse community. And one that acknowledges that we are still a car-centric country, but one that now knows that trends are changing and that we can – and should – make decisions differently than we did even during the time I was on council – and that we can help drive trends with our decisions. And one that in the end builds a stronger, more cohesive, more thriving community that we are all proud of.

I welcome any questions you might have. My contact information is below. I plan to attend the Commission's meeting on Thursday to speak to this as well.

Sincerely, Laura Huth Former Urbana City Council member, Ward 5

Laura Huth, President & CEO do good **Consulting** Fundraising, Communications, Planning, Marketing & More 506 S. Webber, Urbana, IL 61801 217-778-1687 <u>laurahuth@dogoodconsulting.org</u> www.dogoodconsulting.org << Check out our all new website!

Sign up for do good's e-newsletter, Doing Good!