Č I I Ž O F URBANA

DEPARTMENT OF COMMUNITY DEVELOPMENT SERVICES

Economic Development Division

memorandum

TO: Laurel Lunt Prussing, Mayor

FROM: Elizabeth H. Tyler, Community Development Director

DATE: January 8, 2009

SUBJECT: Downtown TIF Project Status Update

Introduction

In October 2008 a staff report (attached) was presented to Council on an analysis of project priorities for downtown Urbana within Tax Increment Finance Districts One and Two. In order to more fully understand the report and exhibits and decide how best to proceed, it was requested that staff provide a more detailed update as to the current status of many of those projects. The following is a more detailed look at the status and objectives of these projects, separated by whether they are revenue generating (development) or non-revenue generating (infrastructure).

Revenue Generating Projects

The second page of "Exhibit A" in the attached previous staff report lists revenue-generating projects ranked by priority. Those placed at the top of the list include those that already have funds committed or are in the planning stages. These include the Denny's Redevelopment (potential developer identified and environmental work ongoing), existing building rehabs which are ongoing as part of the TIF Redevelopment Incentive Program and Gallery District Program, Gateway Shoppes (existing redevelopment agreement), Lincoln Square Village Assistance (existing redevelopment agreement), and the Historic Lincoln Hotel project (new owner and management with anticipated redevelopment agreement). After that, the list is ranked from 1-3 based on level of priority, as identified by the staff team.

The following is an update on the status of projects that City staff is currently working on:

- 1. Denny's Redevelopment The City currently has an option to purchase the property and has worked with a developer on plans to redevelop the site. The site is undergoing environmental testing in order to obtain a No Further Remediation (NFR) Letter from the Illinois Environmental Protection Agency. The NFR letter will allow the City to facilitate the sale of the property to a developer for the purposes of redevelopment.
- 2. Flatiron/Main and Springfield Redevelopment The City currently has an option to purchase the property. The City has also been working with neighboring property owners

to assemble property for a redevelopment opportunity. The site is undergoing environmental testing in order to obtain a No Further Remediation (NFR) Letter from the Illinois Environmental Protection Agency. The NFR letter coupled with a larger redevelopment site will allow the City to solicit proposals for redevelopment of the area.

- 3. Existing Building Rehabs There is interest in a significant remodel of the former location of The Office for a new restaurant and possible upper level loft space. Currently the City is assisting with new businesses that will occupy formerly vacant space such as Fleurish Floral Design shop at the former Record Swap space and Madeline's Gallery that will occupy upper level space above Mirabelle Bakery. Tod and Jon's is now under new ownership and has been renamed Black Dog Bar and Grill.
- 4. Five Points West Development Assistance The City revised the Redevelopment Agreement to allow a hotel use on the site. Prospects to this point has been mainly interested in the outlots. Any incentives will be based on property tax increases due to new development.
- 5. Goodyear Block Redevelopment Staff have been working with the various property owners in the area to assemble land for a redevelopment opportunity. If properties can be successfully assembled, the City will solicit redevelopment proposals for the area.
- 6. Historic Lincoln Redevelopment Assistance Recently purchased by Global Hotel Management, the new owners are working with a well known hotel franchise and a regional restaurant chain for the property. Architectural design for interior improvements is currently underway. The owner is currently acquiring financing to fund the improvements.
- 7. Lincoln Square Assistance The owner is currently investing in improvements to the exterior entrances and doorways. City staff is working with a restaurant owner to locate in the former Milo's space. The City has also recently provided assistance through the TIF RIP or Gallery District Program to several tenants including Common Ground Coop, Calico Jewelry, Transitions, 88 Broadway, and International Galleries. A yoga studio is moving into the former Odd Stone space at the east entrance.
- 8. South Broadway Redevelopment The City is currently working with the owner on a new appraisal for the properties. This will help in negotiating a final price on the properties. The City has done some basic estimates of costs to convert to parking lot use. Staff will talk to potential developers to gauge interest in future redevelopment.
- 9. Five Points East Redevelopment Staff has met with a potential buyer about redevelopment possibilities and potential assistance for property north of Walgreens and Five Points Commerce Centre.
- 10. Strong Redevelopment Allen Strong has demolished the dilapidated Helmick's structure, completing Phase 1 of the agreement for redevelopment of the site for a future bakery/banquet center use.

11. Grummish Commercial Redevelopment – Staff met with Mr. Grummish recently to discuss the possibilities for future redevelopment or updating of the commercial properties along University including the Blockbuster/Ohana Pools building as well as Millhouse Plaza (between Broadway and Race south of University).

Non-Revenue Generating Projects

There are a number of planned infrastructure and beautification improvements identified for the downtown area, as well as several projects that can improve access, navigability, and the image of downtown. A majority of the projects are contingent upon the availability of TIF funds, although some projects may be eligible for other sources of funding such as IDOT grants and funding shares, Motor Vehicle Parking System (MVPS) funds, Motor Fuel Tax (MFT) funds, or Capital Improvement Plan (CIP) funds.

The following is an update on the status of projects that City staff is currently working on:

- 1. Boneyard Improvements With the completion of the Boneyard Master Plan, the project has now entered the design phase. Currently the question is where to complete the first phase of the project. The most likely location is the segment including the area around the North Race Street bridge and adjacent to Silvercreek and Station Theater. Survey work is currently underway.
- 2. Bike Parking Enhancements Staff has worked to improve the number of spaces for Market at the Square and there will be several racks installed adjacent to the Walnut Street entrance in Spring 2009. There is work being done to identify space for more racks near Goose and Crane Alleys.
- 3. Main Street Improvements The City is waiting to hear from the State regarding the grant to help pay for various roadway, parking, and bikeway improvements on Main Street.
- 4. University Avenue Corridor Study Staff is working with Champaign Regional Planning Commission and consultants to complete a study of the University Avenue corridor stretching from State Street in Champaign to Maple Street in Urbana. The goal of the study is to examine how safety and mobility can be improved in the corridor for all transportation modes as well as determining how economic revitalization can occur through streetscaping, infill and redevelopment opportunities, and façade improvements that focus on the pedestrian scale. The study is currently underway and is anticipated to be completed by the summer of 2009.
- 5. Springfield Avenue MED Study Staff is working with the CCRPC and MTD consultants to study mobility enhanced development along Springfield Avenue as part of the larger MiPlan effort.

- 6. Parking Enhancements Staff met to determine a plan of action. The recommendations from the parking consultant were re-ordered slightly to fit current plans, goals, and budgets. The larger staff group was broken down into smaller groups and implementation tasks were assigned accordingly. Specific implementation recommendations will be forthcoming via the budget process. Items with no cost impact will be handled separately.
- 7. Vine Street Lift Station Bids have been opened for the project to reconstruct an underground lift station near the railroad tracks on the east side of Vine Street. A Budget amendment of \$40,000 is needed before the contract is awarded.
- 8. Cunningham/Crystal Lake Drive Signal There is a pending grant from IDOT to signalize the intersection of Crystal Lake Drive and Cunningham Avenue, but it is dependent on there being sufficient traffic to warrant the signals. This is contingent upon there being a significant redevelopment of the remainder of the northeast corner of Five Points up to Crystal Lake Drive. Work has to be done or started by 2010 to receive the grant.
- 9. Downtown to Carle Pathway This pathway would run adjacent to the railroad right of way from the south edge of the Carle campus to downtown Urbana/Leal Park but is dependent upon the Boneyard design and its construction schedule.

Recommendations

With a structured review and prioritization of proposed projects, including those already underway, there will be an improved basis for making decisions with regards to future considerations and how they relate to accomplishing the goals of the various plans that affect the downtown. City staff welcomes City Council comments on the list of projects compiled and the current projects so that there will be further direction on the best approach moving forward.

Prepared by:

Attachments:
Previous Staff Report from October 2008
Project Revenues/Expenditures Spreadsheet
Downtown TIF Projects Map

Project locations from Downtown Plan and TIF Plans

ŮRBÁNA ŮRBÁNA

DEPARTMENT OF COMMUNITY DEVELOPMENT SERVICES

Economic Development Division

memorandum

TO: Laurel Lunt Prussing, Mayor

FROM: Elizabeth H. Tyler, Community Development Director

DATE: October 9, 2008

SUBJECT: Downtown TIF Project Priorities Analysis

Introduction and Background

Over the years, the City of Urbana has adopted a number of plans to promote the development and revitalization of the Downtown. Recent plans include the Downtown Strategic Plan, adopted in 2002, and amendments to the two downtown Redevelopment District Plans (Tax Increment Finance District Numbers One and Two), adopted in 2005. In addition, there are a number of more focused plans that pertain to the downtown, including the Bicycle Master Plan and the Boneyard Creek Master Plan, both adopted in 2008 (see list below).

Plan documents guiding policy and planning decisions in downtown Urbana:

- Urbana 2005 Comprehensive Plan
- Downtown Strategic Plan (2002)
- Tax Increment Finance District #1 Plan & Plan Amendment
- Tax Increment Finance District #2 Plan & Plan Amendment
- Capital Improvement Plan
- Urbana Bicycle Master Plan
- Long Range Transportation Plan
- Boneyard Creek Master Plan
- Champaign County Greenways Plan
- Cunningham Avenue Beautification Plan (being finalized)
- University Avenue Corridor Plan (under preparation)
- Downtown Urbana Parking Study (under preparation)

Other plans and documents set guidelines or regulations that impact the downtown, such as the Mixed Office Residential District Development Guidelines (for portions of Green and Elm Streets), the Champaign County Facilities Plan, the Urbana Zoning Ordinance, and the Urbana Subdivision and Land Development Ordinance.

The Downtown Strategic Plan envisioned a number of ways to move the downtown forward encapsulated as initiatives entitled Downtown Leadership, Image, Center of Urbana, Downtown Neighborhood, Niche Market, and Lincoln Square. The Plan identified a number of specific projects which are illustrated in an exhibit entitled Key Improvement & Redevelopment Sites (copy attached). Similarly, the TIF Plan Amendments identified key project locations throughout the downtown (copies attached).

The City Council goals from 2005 also address downtown redevelopment, under Goal 3:

Create a Vibrant, Energetic Downtown that Provides Needed Services to the City.

Identified activities in the Goals document relate to each of the Downtown Plan initiatives. In addition, specific goals were established to establish a downtown commission, create and implement an improvement plan for the Boneyard, implement public wireless service, create a trail way from Carle to Downtown, increase outdoor activity, and increase outdoor green space.

Many of the initiatives and projects identified in these documents have been accomplished, but much more work remains to be done. Among the important accomplishments in recent years are:

- Completion of streetscape improvements
- Completion of Library project
- Upgrades to Lincoln Square Village (underway)
- Completion of the Stratford Residences project
- Completion of Five Points Commerce Center
- Gateway Shoppes (underway)
- Expansion of TIF Redevelopment Incentive Program
- Established gallery district incentive program
- Courthouse renovation and clock tower
- Establishment of sidewalk cafes
- Improvement to Elm/Main mini-park
- Clean up of Helmick's lumber yard/Strong Banquet Center (underway)
- Completion of Boneyard Creek Master Plan
- Omni Prosthetics redevelopment
- Star Uniforms redevelopment
- Starbucks/Schnucks project
- Main Street bump out
- Blues, Brews, and BBQ event
- Expansion of Market at the Square
- Expansion of Boneyard Arts Festival
- Installation of Wi-Fi nodes
- IMC/Post Office project

Projects that are pending include the following:

- Historic Lincoln Hotel Upgrade
- Redevelopment of Denny's property
- Redevelopment of the Allman property
- Completion of Gateway Shoppes
- Completion of Lincoln Square Village
- Completion of Strong Banquet Center

The list of remaining projects is lengthy and much more can be done to improve our downtown. There are remaining vacancies that can be filled along downtown streets, underutilized sites can be redeveloped with a mix of uses, additional residences can be built or infilled, and major improvements can be made to the downtown infrastructure to provide upgraded mobility, open space/civic area access, and beautification.

With the myriad of projects and guidelines identified within these plans, City Council and staff have been concerned about the need to properly evaluate and prioritize proposed infrastructure and redevelopment projects in order to best meet the goals of the pertinent plans. Consequently, City Council has directed staff to conduct a holistic analysis to identify and prioritize potential projects in the downtown to help guide future decisions that impact annual budgets and influence the overall growth and identity of the downtown. In prioritizing these projects, it is important to consider conformance to the Downtown Strategic Plan, the TIF Redevelopment Plans, and the overall Council Goals, along with other policy documents; to provide for a strategic approach in making the biggest positive impact upon the downtown; and to exercise good fiscal stewardship in promoting the economic well being of the downtown.

The prioritization of these projects at this time is especially important in that many are funded or partially funded by the downtown Tax Increment Finance Districts ("TIF 1" and "TIF 2"). Each of the TIF districts has an expiration date, thus making it important to ensure projects are funded within the available timeframes and that the most important projects are funded prior to less important projects. TIF 1 is set to expire on December 31, 2016 and TIF 2 will expire on December 31, 2022. Considering the time involved in executing the type of projects identified, it is important to plan ahead to resolve strategic funding issues that may potentially arise.

Also of critical importance related to these projects is achieving a healthy balance of implementing public infrastructure and beautification projects with providing redevelopment support for private development projects. Without revenue-generating projects in the form of private developments or expansions and renovations of existing buildings, the goals of the Downtown Strategic Plan and Redevelopment Plans will not be met and there will be reduced revenues generated to help accomplish the goals set forth in the plans. In order for the revitalization of the downtown to be truly effective, it is critical that public funds be leveraged by private investment and that there is a good balance of public and private projects.

Approach

In undertaking the analysis of the downtown projects, staff from the Executive, Community Development, Finance, and Public Works departments worked together as a team to review all of the pertinent planning and budgeting documents to create a master list of potential projects. These were then reviewed for status, redundancy and potential conflicts with other projects. A revised list of projects was then compiled along with projected costs and these were categorized according to whether they would be revenue generating or non-revenue generating. Staff reviewed these lists and assigned priorities based upon a number of strategic criteria, including compliance with the relevant plans, project readiness, cost, and effectiveness in meeting City goals to energize the downtown. Revenue projections were evaluated to discern the City's ability to participate in and pay for the identified projects to help provide guidance to City Council in making future funding decisions. The balance between revenue generating and non-revenue generating projects was also considered.

Revenue Generating Projects

The second page of "Exhibit A" lists revenue-generating projects ranked by priority. Those placed at the top of the list include those that already have funds committed or are in the planning stages. These include the Denny's Redevelopment (developer identified and environmental work ongoing), existing building rehabs which are ongoing as part of the TIF Redevelopment Incentive Program and Gallery District Program, Gateway Shoppes (existing redevelopment agreement), Lincoln Square Village Assistance (existing redevelopment agreement), and the Historic Lincoln Hotel project (new owner and management with anticipated redevelopment agreement). After that, the list is ranked from 1-3 based on level of priority, as identified by the staff team.

Those ranked "1" were generally ranked so based on their importance to downtown (either by location or prominence) or because of the likelihood of development or redevelopment of the property in a reasonable timeframe. Another criterion was the current condition of the building or site. Buildings or sites that might be considered "blighted" or underused were given higher priority, especially if they met the other criteria.

A map attached as Exhibit B depicts the downtown area with the location of the various planned projects. Revenue generating projects are numbered and color coded. The numbers in green are highest priority, those in yellow are middle priority, and those in red are lowest priority (optional or as budget allows). The numbers correspond to the descriptions of each project below the aerial. Non-revenue generating projects are also shown on the map in their proposed locations.

Non-Revenue Generating Projects

There are a number of planned infrastructure and beautification improvements identified for the downtown area, as well as several projects that can improve access, navigability, and the image of downtown. A majority of the projects are contingent upon the availability of TIF funds, although some projects may be eligible for other sources of funding such as IDOT grants and funding shares, Motor Vehicle Parking System (MVPS) funds, Motor Fuel Tax (MFT) funds, or

Capital Improvement Plan (CIP) funds. By far, the largest project planned for the area is the Boneyard Creek Master Plan Improvements, with a projected cost of \$8,550,000. Other large projects include the downtown section of the Cunningham Corridor Beautification, Broadway Avenue Streetscape, Parking Expansion Projects (including possible deck expansion), Race Street Reconstruction, Main Street Reconstruction/Bike Lanes, and Green Street Reconstruction/Path.

Based upon an internal staff analysis, these projects are listed by type and are ranked 1-3 by suggested priority. Projects ranked "1" were deemed to be of high importance, "2" of middle importance, and "3" are optional projects, or as budget allows. Major infrastructure projects that are currently planned are shown on the first page of Exhibit A (attached).

Fiscal Analysis

Amounts currently in the projected budget, estimated costs, and the amounts not budgeted in TIF fund projections are laid out in the Exhibit A spreadsheet. For the revenue-generating projects, the revenue generated from incremental property tax revenues over the life of the TIF in which it would be located is also shown.

The total estimated cost for all projects planned in TIF 1 and TIF 2 is \$44,655,000, of which \$15,294,609 is currently in the projected budget. That leaves over \$29 million not budgeted in the TIF projections. Current TIF projections show a remaining balance of unspent funds in TIF 1 of \$847,958 and in TIF 2 of \$9,893,107. That is equal to a total of about \$10,750,000 in money that could be spent on other TIF projects. This leaves a shortfall of roughly \$18-19 million in monies not currently projected to be available for planned TIF projects.

This gap in available funds to pay for downtown projects will need to come from revenues generated from development and redevelopment that will create new TIF fund revenue. The estimated TIF revenue generated if ALL of the projects planned were to be constructed is just over \$16 million. That will get the City close to the goal of being able to accomplish all the planned projects, assuming there is enough time remaining in the TIF Districts for them to accrue revenue once the new projects come on the tax rolls.

However, it is highly unlikely that all of the revenue generating projects identified or their equivalent will occur, thus a focus on those projects that are highest priority first and budgeting for others only as funds become available is the most reasonable course of action for the City to pursue at this time.

Recommendations

With a structured review and prioritization of proposed projects, as presented here, there will be an improved basis for making decisions with regards to future budget considerations and how they relate to accomplishing the goals of the various plans that affect the downtown. City staff welcomes City Council comments on the list of projects compiled and the assigned priorities. The tool presented here can be modified and employed as the City moves forward in considering future capital improvement and developer assistance projects in the downtown.

Conclusion

It is important to work diligently with property owners and developers to encourage development and redevelopment of properties in accordance with plan goals as it is the revenue generated from these projects that will make infrastructure and beautification projects possible and will best implement the policies set forth in the Downtown Plan and TIF Redevelopment Plans.

Residential and commercial growth and increased cultural activity are necessary for the economic health of downtown Urbana. Working with property owners, developers, and businesses to create better places that meet the current and future needs will help encourage positive change. Signs of positive change are evident with several new businesses in Lincoln Square, multiple new galleries, coffee shops, and new ownership/management at the Historic Lincoln Hotel. Yet there are still areas that need attention in order for downtown Urbana to fully live up to its potential as a vibrant heart of the community.

Attachments:
Project Revenues/Expenditures Spreadsheet
Downtown TIF Projects Map
Project locations from Downtown Plan and TIF Plans

Exhibit "A"

Downtown Urbana Project Priorities To be Funded by TIF 1, 2, & 4

Non-Revenue Generating Projects

Priority*	Project Description	Plan/s	Included in Proj. Budget	Est. Cost	Not in TIF Fund Proj.	Other Fund Sources	Schedule
	Streetscape/Lighting						
1	Broadway Avenue Streetscape	TIF 1, TIF 2	\$1,000,000	\$1,000,000	\$0		2011-2012
1	Cunningham Avenue Corridor Beautification - Saline to RR Bridge	Other, TIF 4	\$0	\$1,940,000	\$1,940,000	IDOT	2011
1	Five Points SW Corner Gateway Feature	TIF 2	\$0	\$200,000	\$200,000		0-5
1	Main Street Improvements	TIF 1, TIF 2	\$800,000	\$800,000	\$0	Grant	2009-2010
1	Main/Springfield Plaza	TIF 1, TIF 2	\$0	\$400,000	\$400,000		0-5
1	Race Street Streetscape	TIF 2	\$300,000	\$300,000	\$0		2011-2013
1	University Avenue Corridor Enhancement	Other	\$0	\$500,000	\$500,000	IDOT	0-5
2	Enhance Crystal Lake Park-Downtown linkage	Comp Plan	\$0	\$100,000	\$100,000		5-10
2	Green Street Streetscape	TIF 2	\$0	\$600,000	\$600,000		Tied to Devt.
2	Streetscape Amenities - misc. streetscape, lighting, benches, etc.	TIF 2	\$250,000	\$800,000	\$550,000		Ongoing
	Parking						
1	Parking Deck Rehab Analysis	Parking Study	\$0	\$20,000	\$20,000	MVPS	0-5
1	Parking Improvements	TIF 1	\$0	\$500,000	\$500,000	MVPS	Ongoing
1	Parking Signage	Parking Study	\$0	\$200,000	\$200,000	MVPS	0-5
2	Parking Expansion	TIF 2	\$0	\$1,200,000	\$1,200,000	MVPS	Tied to Devt.
3	Parking Deck/Deck Expansion	Parking Study	\$0	\$10,000,000	\$10,000,000	MVPS	10-15
	Boneyard						
1	Boneyard Improvements: Main/Springfield to Denny's Redevt.	TIF 2, Boneyard		\$2,850,000			2008-2016
1	Boneyard Improvements: Denny's Redevt. To Griggs St.	TIF 2, Boneyard		\$2,105,000	,220,000 \$2,000,000		2008-2016
1	Boneyard Improvements: Griggs St. to Broadway	TIF 2, Boneyard	\$6,550,000	\$3,220,000			2008-2016
1	Boneyard Improvements: Broadway to Vine	TIF 2, Boneyard		\$125,000			2008-2016
1	Boneyard Improvements: Vine to University Ave.	TIF 2, Boneyard		\$250,000			2008-2016
	Trails and Paths						
1	Carle to Downtown Trail/Leal Park	TIF 2, Comp Plan	\$300,000	\$300,000	\$0		2009-2010
3	Side Path - Main Street to Lincoln Ave., parallel to Boneyard	Bike Master Plan	\$0	\$175,000	\$175,000	CIP	10-15
	Street/Infrastructure						
1	Bike Parking Enhancements/Marketing	Parking Study, Bike	\$0	\$50,000	\$50,000		2012
1	Race Street Reconstruction - California to Park, street, bridge, signal	LRTP, TIF 2	\$1,700,000	\$1,700,000	\$0		2011-2013
1	Vine Street Lift Station	TIF 2	\$200,000	\$200,000	\$0		2009
2	Cunningham/Crystal Lake Drive Signal	LRTP, TIF 2	\$300,000	\$300,000	\$0	IDOT	2009-2010
2	Green Street Reconstruction/Path - Lincoln to Race	LRTP, TIF 2	\$0	\$1,000,000	\$1,000,000	MFT	10-15
2	Urbana Avenue Improvements - Main to Oregon	TIF 2	\$750,000	\$750,000	\$0		2011-2012
3	Maple Street Improvements	TIF 2	\$0	\$800,000	\$800,000		10-15
3	Water/Walnut Street/Sidewalk Improvements	TIF 1	\$400,000	\$400,000	\$0		2013-2014

Sub-Total \$12,550,000 \$32,785,000 \$20,235,000

^{* 1=}High Importance, 2=Middle Importance, 3=Optional or as opportunity or budget allows

Revenue Generating Projects

Priority*	Project Description	Plan/s	Included in Proj. Budget	Est. Cost	Not in TIF Fund Proj.	Rev. Generated	Schedule
1+	Denny's Redevelopment	TIF 2	\$397,000	\$450,000	\$53,000	\$900,000	Tied to Devt.
1+	Existing Building Rehabs	TIF 1	\$240,500	\$120,000	-\$120,500	\$100,000	Ongoing
1+	Existing Building Rehabs	TIF 2	\$480,000	\$600,000	\$120,000	\$400,000	Ongoing
1+	Five Points West Redevt. Assistance	TIF 2	\$1,085,858	\$1,000,000	-\$85,858	\$1,400,000	2009-2019
1+	Goodyear Block Redevelopment	TIF 2	\$0	\$450,000	\$450,000	\$800,000	0-5
1+	Historic Lincoln Redevelopment Assistance	TIF 2, TIF 1	\$541,251	\$1,000,000	\$458,749	\$1,000,000	2009-2016
1+	Lincoln Square Assistance	TIF 2	\$0	\$1,000,000	\$1,000,000	\$500,000	Tied to Devt.
1	401 N. Broadway Redevt.	Downtown	\$0	\$300,000	\$300,000	\$800,000	Tied to Devt.
1	Adult Ed./Early Childhood/Administration Building/Cosmetology	TIF 2	\$0	\$1,000,000	\$1,000,000	\$1,600,000	Tied to Devt.
1	Five Point East Redevt. Assistance	TIF 2	\$0	\$500,000	\$500,000	\$500,000	Tied to Devt.
1	Flatiron/Main & Springfield New Development Assistance	TIF 2	\$0	\$700,000	\$700,000	\$1,100,000	Tied to Devt.
1	Green/Race Redevelopment	TIF 2	\$0	\$500,000	\$500,000	\$1,000,000	Tied to Devt.
1	Grumish Commercial Redevt.	Downtown	\$0	\$500,000	\$500,000	\$500,000	Tied to Devt.
1	Strawberry Fields Expansion/Redevelopment	TIF 2	\$0	\$250,000	\$250,000	\$400,000	Tied to Devt.
1	Timpone Block Redevelopment	TIF 1, miPlan, Downtown	\$0	\$200,000	\$200,000	\$800,000	Tied to Devt.
2	Gill Site Redevelopment	TIF 2	\$0	\$500,000	\$500,000	\$700,000	Tied to Devt.
2	Main/Vine SE Redevelopment	TIF 2	\$0	\$450,000	\$450,000	\$800,000	Tied to Devt.
2	Millhouse Plaza Redevt incorporate corner streetscape enhancements	Downtown	\$0	\$300,000	\$300,000	\$600,000	Tied to Devt.
2	Race/University Corner Redevt.	TIF 2	\$0	\$750,000	\$750,000	\$800,000	Tied to Devt.
3	County Plaza Redevelopment	TIF 1, TIF 2	\$0	\$800,000	\$800,000	\$800,000	Tied to Devt.
3	Weaver Green/Cedar Redevelopment	TIF 2	\$0	\$500,000	\$500,000	\$700,000	Tied to Devt.
		Sub-Total	\$2,744,609	\$11,870,000	\$9,125,391	\$16,200,000	·

^{* 1+=} High Importance, Underway or Funds Committed, 1=High Importance, 2=Middle Importance, 3=Optional or as opportunity or budget allows

Cost Sub-Total 1	\$32,785,000		
Cost Sub-Total 2	\$11,870,000		
Total Cost All Projects	\$44,655,000		
Currently Budgeted	\$15,294,609		
Not in TIF Fund Projections	\$29,360,391		
Est. Rev. Generated New Projects	\$16,200,000		
Cumulative Estimated Fund Balance 2008-2015 - TIF 1	\$847,958		
Cumulative Estimated Fund Balance 2008-2022 - TIF 2	\$9,893,107		
Total Estimated TIF 1 & 2 Fund Budget**	\$26,941,065		
Estimated TIF Fund Balance	\$2,419,326		

^{**} Assuming development of all revenue generating projects within TIF district timeframes

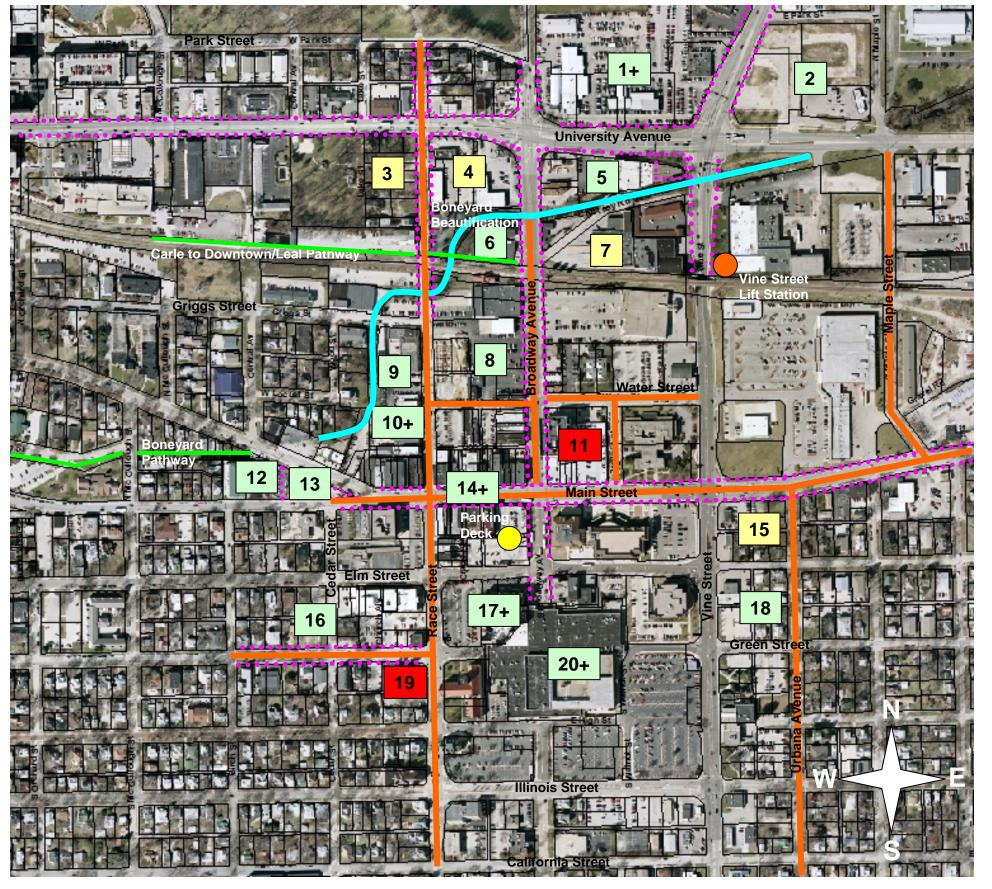


Exhibit "B": Downtown Urbana Planned TIF Projects

Streetscape Project



Parking Project



Trail/Path Project



Street/Infrastructure Project

Revenue Generating Projects

2 High Priority



Medium Priority



Lower Priority

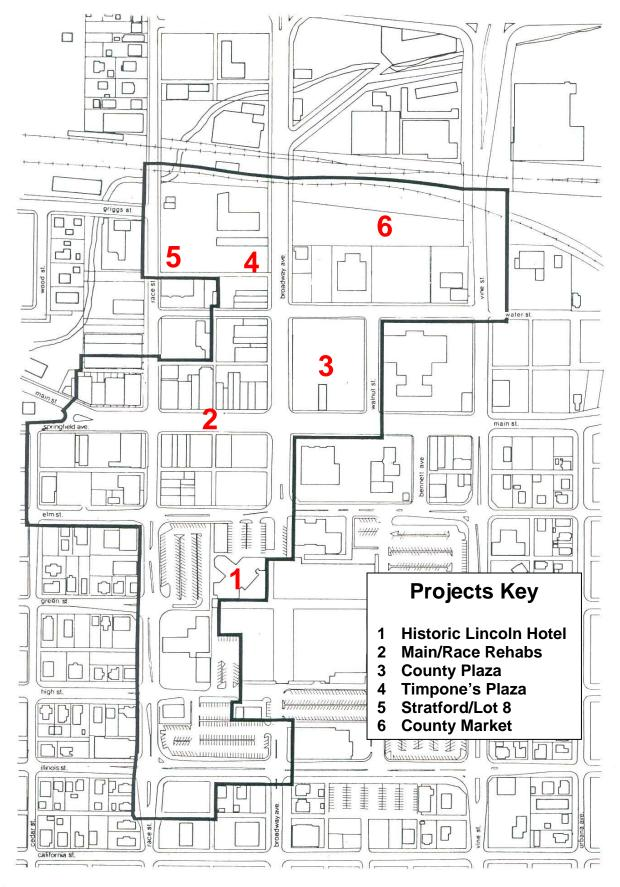
- Five Points West Redevelopment inline retail shops or possible hotel development plus development of
- Five Points East Redevelopment tenanting of in-line shops, development of outlot, and redevelopment of former Dust and Sons and Arrow Glass sites
- 3. Race/University Corner Redevelopment
 mixed-use or commercial development
 that takes advantage of Leal Park
 amenity
- 4. Millhouse Plaza Redevelopment updating or redevelopment for commercial use to incorporate corner streetscape enhancements
- 5. Five Points SW Redevelopment updating or redevelopment for commercial use taking advantage of high visibility and incorporating gateway feature
- 6. 401 North Broadway Redevelopment extensive remodeling or commercial redevelopment that takes advantage of Boneyard amenity
- 7. Gill Site Redevelopment higher density mixed-use or commercial redevelopment that takes advantage of Boneyard amenity

- 8. Timpone Block Redevelopment mixed commercial/residential development with possible parking structure incorporated
- 9. USD116/Adults Ed./Cosmetology Redevelopment – mixed-use redevelopment incorporating USD offices/adult ed. as possible tenants
- 10. Denny's Redevelopment mixed-use development that takes advantage of Boneyard amenity
- 11. County Plaza Redevelopment updating or redevelopment of County Plaza site for retail/office or retail/residential with public plaza
- 12. Strawberry Fields Redevelopment redevelopment or expansion of Strawberry Fields, possibly as part of a larger Main/Springfield redevelopment
- 13. Flatiron/Main & Springfield
 Redevelopment redevelopment of
 Allman and Kirby Firestone sites
 possibly incorporating Strawberry Fields
 property and public plaza
- 14. Existing Building Rehabs façade loan incentives and other incentives for rehab, remodeling, or expansion of existing downtown buildings or Lincoln Square tenant spaces

- + Project underway or funds committed
- 15. Main/Vine SE Redevelopment retail redevelopment or office development to take advantage of courthouse proximity
- 16. Weaver Green/Cedar Development mixed-use or residential development on currently vacant site
- 17. Historic Lincoln Hotel Rehab complete remodel and rebranding of hotel to make it a vibrant asset to downtown and catalyst for growth
- 18. Goodyear Block Redevelopment commercial or mixed-use redevelopment of currently underutilized available property
- 19. Green/Race Redevelopment higher density mixed-use redevelopment that takes advantage of location between downtown and campus
- 20. Lincoln Square Assistance continue to support rehab/remodeling and tenant attraction and assistance

Created
September 8,
2008 by RLB,
City of Urbana
Community
Development
Services



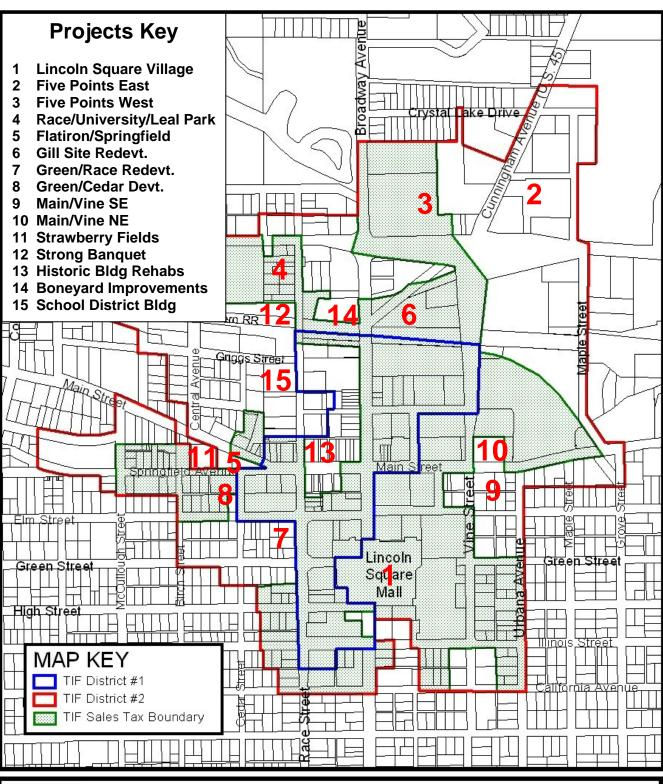


TAX INCREMENT ALLOCATION DISTRICT

Project Locations

Figure 7

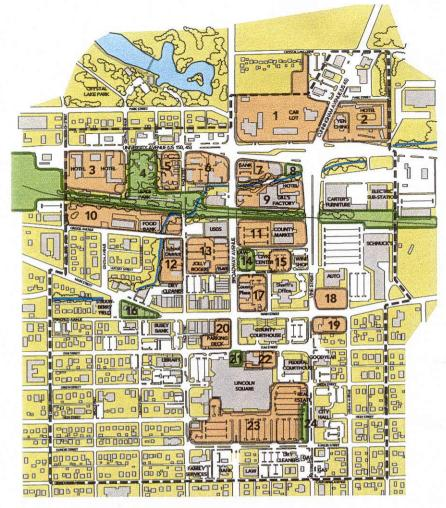






Tax Increment Finance Districts 1 & 2 **Project Locations**Figure 7





- Commercial Redevelopment Locate buildings on frontage property lines and integrate landscaped pedestrian connections.
- Commercial Redevelopment Locate buildings on frontage property lines and integrate landscaped pedestrian connections.
- 3. Medical Expansion Integrate buildings into Leale Park setting. Provide pedestrian connections to proposed walking/biking corridor.
- 4. Leale Park Expansion Expand park south to new pedestrian walking/biking corridor. Develop new parking lot to serve park and abutting businesses.
- Mixed Commercial/Residential Redevelopment Provide attractive frontage and connection to Leale Park.
- Long-Term Commercial Redevelopment Incorporate corner streetscape enhancements.
- Commercial Redevelopment Integrate pedestrian access via Boneyard Creek and connect to "Near North" development.
- Gateway Feature Construct a focal point entrance feature for Downtown Urbana. Provide pedestrian connection to "Near North" development.
- 9. Long-Term Housing Redevelopment Develop three-story residential with parking in center. Provide pedestrian connection between development at University and Cunningham and the proposed walking/biking corridor.
- Housing Redevelopment Develop infill multi-family housing.
- 11. Mixed Commercial/Residential Redevelopment Develop two stories of residential above ground level shops along Broadway frontage. Develop three-story residential fronting Vine Street. Provide parking in center of block with access through commercial development. Connect function to proposed public square.
- 12. Parking Expansion Provide connection along Boneyard Creek south to Main Street.
- 13. Mixed Commercial/Residential Redevelopment Develop two stories of residential above ground level shops. Provide 2 levels of parking in center of development covered by rooftop garden for residents.

- 14. Public Square Construct new public gathering space to connect commercial development and Civic Center.
- 15. Parking Expansion Potential for additional structured parking on municipal property.
- 16. Public Square Develop public gathering space in landscaped setting. Reuse brick structure for entertainment-type business such as a restaurant. Demolish small gas station structure.
- 17. Streetscape Enhancement Enhance perimeter of County Plaza along Main and Broadway to include lighting, trees and planters. Explore possibility of developing public gathering space on southwest corner of site.
- 18. Commercial Development Locate buildings on comer frontage property lines and integrate landscaped pedestrian connections. Potential relocation site for Elite Diner.
- 19. Commercial Development Locate buildings on comer frontage property lines and locate parking to the east. Potential relocation site for Elite Diner.
- 20. Long-Term Commercial/Parking Expansion Convert ground level to commercial use. Add additional level of parking to structure.
- 21. Public Square Redevelop Post Office parking lot into public gathering space for festivals, performances and a portion of the outdoor farmers market. Extend parapet wall of Lincoln Square to match height of Post Office and incorporate showcase display windows. Construct new mall entrance feature on axis with Broadway Avenue.
- 22. Post Office Reuse Locate proposed year-round public market in Post Office structure. Incorporate smaller branch office of Post Office into reuse.
- 23. Parking Lot Enhancement Reconfigure parking lot to include trees. Repair and resurface parking lot. Potential relocation site for Elite Diner.
- 24. City Hall Access Improvement Reconfigure parking lot to provide short-term parallel parking for access to City Hall on Vine Street. Incorporate pedestrian access into improvement to link City Hall and Lincoln Square Mall.



FIGURE 31:

PLAN DATE AUGUST 2001



