

# CITY OF URBANA, ILLINOIS DEPARTMENT OF PUBLIC WORKS

### **ADMINISTRATION**

# MEMORANDUM

**TO:** Bruce K. Walden, Chief Administrative Officer

**FROM:** William R. Gray, P. E., Public Works Director

**DATE:** May 9, 2002

**RE:** An Ordinance Vacating An Alley

(Between Goodwin Avenue and Harvey Street, North of Clark Street)

## **INTRODUCTION**

The City of Urbana has entered into an agreement with the University of Illinois regarding the vacation of certain rights-of-way in the North Research Park area. The City has recently received a letter from Vice Chancellor Charles C. Colbert, requesting the vacation of the subject alley, which is illustrated as Alley #8 on Exhibit B of the attached agreement.

# **RECOMMENDATION**

Enclosed please find a draft of an ordinance vacating the subject alley. Since the University of Illinois is now the landowner of all property adjacent to both sides of this alley and has requested the alley be vacated, it is recommended that City Council consider approval of the attached ordinance at the Committee of the Whole Meeting on May 13, 2002, for passage at the City Council Meeting on May 20, 2002.

WRG:klf

Attachments: Draft Ordinance

Letter from Charles C. Colbert

Agreement Concerning Vacation of Certain Rights-of-Way

## ORDINANCE NO. 2002-05-048

## AN ORDINANCE VACATING AN ALLEY

(Between Goodwin Avenue and Harvey Street, North of Clark Street)

WHEREAS, in an agreement with the Board of Trustees of the University of Illinois relating to various rights of way and other related matters, which agreement was approved by the Urbana City Council in Ordinance No. 2001-08-083, the City of Urbana agreed that the vacation of the alley described in this Ordinance was in the best interests of the public; and

WHEREAS, the University of Illinois owns all of the real property which abuts on both sides of the alley herein vacated; and

WHEREAS, the vacation of the alley described below will not impair access to any property other than that property owned by the University of Illinois; and

WHEREAS, the City Council has determined that the nature and extent of the public use or public interest to be subserved is such as to warrant the vacation of the alley sought therein to be vacated.

NOW, THEREFORE, BE IT ORDAINED BY THE CITY COUNCIL OF THE CITY OF URBANA, ILLINOIS, as follows:

<u>Section 1.</u> That the City Council of the City of Urbana, Illinois, hereby vacates, subject to the terms set forth in this Ordinance, the following-described alley:

A portion of the Southeast Quarter of Section 7, Township 19 North, Range 9 East of the Third Principal Meridian, Champaign County, Illinois, more particularly described as follows:

All of the east-west public alley in the block bounded by University Avenue on the north, Clark Street on the south, Goodwin Avenue on the west and Harvey Street on the east. Said alley being adjacent to Lots 7, 8, 9, 10, 11, 12, 13 and 14 in Jonathan N. Houser's Heirs Subdivision of Lots 24 and 25 of M. W. Busey's Heirs Addition to Urbana.

Said tract containing 3,514 square feet, more or less, all situated in the City of Urbana, Champaign County, Illinois.

Section 2. The City Council of the City of Urbana, Illinois, hereby finds and determines that the public interests will be subserved as a result of this vacation ordinance because the nature and extent of the public use or public interests in such alley is such as to warrant the vacation, especially when considering the relief to the public from further burden and responsibility of maintaining the alley herein vacated. Furthermore, the aforementioned agreement with the Board of Trustees of the University of Illinois addresses the appropriate compensation for all matters in connection herewith.

<u>Section 3.</u> This ordinance shall become effective immediately. The Board of Trustees of the University of Illinois owns the parcels which abut upon the alley vacated herein.

Section 4. The title to the vacated alley shall vest in the Board of Trustees of the University of Illinois subject to any easement or easements in favor of the City or others or any public utilities, their successors or assigns, to operate, maintain, renew, and reconstruct their facilities as now existing on, over, or under that part of the right of way, unless and until such owner of the land abutting thereon shall cause the rearrangement, removal, or relocation of all said facilities, and shall pay and be responsible for all reasonable costs and expenses as shall be incurred in association therewith.

Section 5. That the City Clerk is directed to record a certified copy of this ordinance with the Recorder of Champaign County, Illinois.

This Ordinance is hereby passed by the affirmative vote, the "ayes" and "nays" being called of three-fourths  $(3/4^{\rm th},{\rm s})$  of the members of the City Council of the City of Urbana, Illinois, at a regular meeting of said City Council.

PASSED	by	the	City	Council	this		day	of			. ,
 •											
AYES:											
NAYS:											
ABSTAIN	IED:										
					Phyl	lis D.	Cla	rk,	City	Clerk	
APPROVE	D by	the t	Mayoı	this	day	/ of _					. •
						Tod	Satte	rthw	vaite	, Mayor	_

#### ORDINANCE NO. 2001-08-083

# AN ORDINANCE APPROVING AN AMENDED AGREEMENT CONCERNING THE VACATION OF CERTAIN RIGHTS-OF-WAY (North Campus University of Illinois)

WHEREAS, in Ordinance No. 2001-07-077, the Council approved a certain agreement between the City of Urbana, Illinois and the University of Illinois regarding the vacation of certain rights-of-way subject to an amendment; and

WHEREAS, the said agreement approved in Ordinance No. 2001-07-077 has been the subject of further suggested revisions; and

WHEREAS, the agreement attached hereto incorporates all amendments and suggested revisions.

NOW, THEREFORE, BE IT ORDAINED BY THE CITY COUNCIL OF THE CITY OF URBANA, ILLINOIS, as follows:

Section 1. That Ordinance No. 2001-07-077 is hereby repealed and the agreement approved therein having never been adopted by the University of Illinois is hereby withdrawn and rescinded.

Section 2. That an Agreement Between the City of Urbana, Illinois and The Board of Trustees of the University of Illinois Concerning the Vacation of Certain Rights-of-Way (North Campus University of Illinois), in substantially the form of said Agreement attached hereto incorporating the exhibits created in conformity with the Agreement as shall be approved by the Chief Administrative Officer, be and the same is hereby authorized and approved.

Section 3. That the Mayor of the City of Urbana, Illinois, be and the same is hereby authorized to execute and deliver and the City Clerk of the City of Urbana, Illinois, be and the same is authorized to attest to said execution of said Agreement as so authorized and approved for and on behalf of the City of Urbana, Illinois.

PASSED by the City Counc	il this	, day of,
·		
AYES:		
NAYS:		
ABSTAINS:		
		Phyllis D. Clark, City Clerk
APPROVED by the Mayor th	is	_ day of,
		Tod Satterthwaite, Mayor

## AN AGREEMENT CONCERNING THE VACATION OF CERTAIN RIGHTS-OF-WAY

This Agreement, made and entered into this 1 day of Oct., 2001, by and between the CITY OF URBANA, ILLINOIS, a municipal corporation, by and through its Mayor and the members of its City Council, being its corporate authorities, hereinafter referred to as "City" and THE BOARD OF TRUSTEES OF THE UNIVERSITY OF ILLINOIS, hereinafter referred to as "University" and the UNIVERSITY OF ILLINOIS FOUNDATION;

#### WITNESSETH:

WHEREAS, the University of Illinois has significant capital development plans for the Urbana Campus in an area bounded by Springfield Avenue, Harvey Street, Mathews Avenue, and Goodwin Avenue that require the vacation of certain City rights-of-way, and has asked the City to consider vacating those rights-of-way to accommodate the development plans; and

WHEREAS, the City is willing to consider vacation of those alleys involved in the development plans, and is also willing to consider vacation of the streets involved in the development plans after receiving public comment during the public hearings required under ordinances of the City.

NOW, THEREFORE, inconsideration of all of the foregoing and the benefits which may accrue to both the City and the University by virtue of such vacations, the parties agree as follows:

Section 1. Definitions. As used in this Agreement, the following words shall the meanings ascribed to them in this Section:

- a. "Agreement" means this Agreement concerning the University of Illinois North Campus Area and associated City of Urbana rights-of-way.
- b. "Rights-of-way" shall mean the City of Urbana streets and alleys described in Exhibit A.

Section 2. Rights-of-Way Vacation/Alleys. The City of Urbana agrees to vacate the alley rights-of-way referred to below in this Section 2, by wording such vacation to specifically vacate and convey title to such former right-of-way to the University of Illinois as soon as practicable after approval of this Agreement.

- (a) The alley between Mathews Avenue and Goodwin Avenue illustrated as #1 on Exhibit B and north of Stoughton Street. This alley must be vacated to the University by June 30, 2001.
- (b) The alley between Mathews Avenue and Goodwin Avenue north of Clark Street and illustrated as #2 on Exhibit B.
- (c) The alley between Mathews Avenue and Goodwin Avenue, north of Main Street and illustrated as #4 on Exhibit B
- (d) The remaining portion of public alley between Goodwin Avenue and Harvey Street, north of Main Street and illustrated as #7 on Exhibit B.

Section 3. Right-of-Way/Streets. The City of Urbana agrees to consider the vacation of the following street rights-of-way as soon as practicable after the requisite public hearing thereon:

- (a) Clark Street between Mathews Avenue and Goodwin Avenue and illustrated as #3 on Exhibit B.
- (b) Main Street between Mathews Avenue and Goodwin Avenue and illustrated as #5 on Exhibit B.
- (c) Stoughton Street between Mathews Avenue and Goodwin Avenue and illustrated as #6 on Exhibit B.

<u>Section 4.</u> <u>Later Vacation/Alleys.</u> The following alleys will be vacated by the City if and when the University of Illinois is record owner of all properties abutting thereon.

- (a) The alley between Goodwin Avenue and Harvey Street, north of Clark Street and illustrated as #8 on Exhibit B.
- (b) The alley between Goodwin and Harvey Street north of Stoughton Street and illustrated as #10 on Exhibit B.
- (c) The alley between Goodwin Avenue and Harvey Street north of Springfield Avenue and illustrated as #12 on Exhibit B.
- (d) The remaining portion of public alley between Mathews Avenue and Goodwin Avenue, north of Springfield Avenue and illustrated as #13 on Exhibit B.

Section 5. Later Vacations/Streets. The City of Urbana agrees to consider the vacation of the following streets as soon as practicable following the public hearing thereon and after the University is in title of all abutting property.

- (a) Clark Street between Goodwin Avenue and Harvey Street and illustrated as #9 on Exhibit B.
- (b) Stoughton Street between Goodwin Avenue and Harvey Street and illustrated as #11 on Exhibit B.
- (c) Main Street between Harvey Street and Goodwin Avenue and illustrated as #14 on Exhibit B.
- (d) Gregory Place Vacation. The City agrees that it will vacate Gregory Place between Oregon Street and Nevada Street to the University at no cost for the purpose of the development of the private East Campus Commercial Center, subject to a mutually agreeable development agreement.

Section 6. Rights-of-Way Closure. While consideration of the vacation of the subject rights-of-way is ongoing and in recognition of the complex timing factors involved, the City agrees that the following rights-of-way shall be closed to general traffic and may be used by the University and its contractors for construction staging and other activities for the University's planned improvements:

- □ Main Street between Mathews Avenue and Goodwin Avenue and illustrated as #5 on Exhibit B.
- □ Stoughton Street between Mathews and Goodwin and illustrated as #6 on Exhibit B.

Section 7. Compensation. The University recognizes that the City of Urbana has obtained appraisals to assess the value of the benefits accruing to the University of Illinois should the vacation of the above said parcels occur. After study of such appraisals, all parties agree that should all the above vacations occur, the University will pay to the City of Urbana the total of two million, nine hundred thousand dollars (\$2,900,000) in accordance with the following schedule:

- (a) The first installment shall be paid within thirty (30) days after the City has approved vacation of all streets and alleys listed in Sections 2 and 3, whichever is later.
- (b) The second and third installments shall be paid by August 1, 2002 and August 1, 2003.
- (c) The fourth and final installment will be paid within thirty (30) days after the City's vacation of all right-of-way illustrated in Sections 4 and 5(a) through 5(c) above.

If any of the subject rights-of-way vacations do not occur prior to August 1, 2003, the amount of the payment due the City shall be reduced pro rata on a square foot basis.

Section 8. Easements. The vacation of rights-of-way listed herein shall be subject to specific utility easements outlined in Exhibit C.

Section 9. Salvage. Within forty-five (45) days of the vacation of said rights-of-way, and weather permitting, the City shall remove all City owned parking meters in the subject area. In addition, within forty-five days of the University of Illinois' notice to the City that any of the rights-of-way will be closed, the City shall have the right to enter upon the former rights-of-way for the purposes of salvaging any and all materials and person property including but not limited to, light standards, parking meters, paving stones and bricks, sewer castings, traffic signs, and the like.

Section 10. Traffic Impacts. The University acknowledges that the cost of any traffic-related improvements including the installation of traffic signals or intersection improvements required as a result of University development of the area will be at the expense of the University.

<u>Section 11.</u> <u>Legislation.</u> The University of Illinois agrees to use its best efforts to support appropriate State of Illinois legislation on tax base sharing or financial impact assistance.

Section 12. Joint Planning. The parties agree to cooperatively plan for the private development of land between Lincoln Avenue, Harvey Street, Springfield Avenue, and University Avenue. Said planning area may also include the University Avenue corridor from approximately Carle Foundation property to Wright Street. Said plan will include future land use designations, zoning and traffic circulation recommendations. The goal of the planning effort is the City's adoption and subsequent implementation of the plan as an element of the Urbana Comprehensive Plan.

The University further agrees to notify the City at least 45 days prior to the Board of Trustee approval of the acquisition of property outside of its Master Plan boundary. The City will make its best effort to keep said information in strict confidence. In addition, the City agrees to notify the University within five (5) days of the City's receipt of application for a request for a change in zoning, a zoning variance, special or conditional use and prior to the issuance of permits from non-University property owners to build, significantly remodel, or demolish structures within the boundaries of the University of Illinois Master Plan, dated October 1996 and as may be amended from time to time.

In addition, the parties agree to issue a joint request for proposals for properties described in Exhibit D within thirty-six (36) months of the date of this Agreement for said property's private redevelopment. This agreement shall not preclude the University of Illinois's right to establish a gateway structure on this site. It is understood that the University will pay fees in lieu of taxes (or the University Foundation will pay real estate taxes) on real estate acquired by the University (or Foundation) in the area between University Avenue, Springfield Avenue, Lincoln Avenue and Harvey Street, provided such real estate is used solely for income producing purposes. If such real estate is leased to a for-profit entity, the tenant's interest is subject to taxation.

Section 13. Notices. Any notices required or permitted hereunder shall be in writing and shall be delivered via certified mail, addressed to the parties as follows, unless otherwise indicated in the future.

If to the City of Urbana:

Chief Administrative Officer City of Urbana 400 S. Vine Street Urbana, Illinois 61801

City Attorney City of Urbana 400 S. Vine Street Urbana, Illinois 61801

If to the University of Illinois:

The Board of Trustees of Administration

The University of Illinois

506 South Wright Street Urbana, Illinois 61801 Vice Chancellor for

and Human Resources 354 Henry Administration Building Swanlund Administration

> 601 East John Street Champaign, Illinois 61820

IN WITNESS WHEREOF, the City of Urbana and University have caused this Agreement to be executed in their respective capacities effective as of the day and year first above written.

THE BOARD OF TRUSTEES OF THE UNIVERSITY OF TIGINOIS

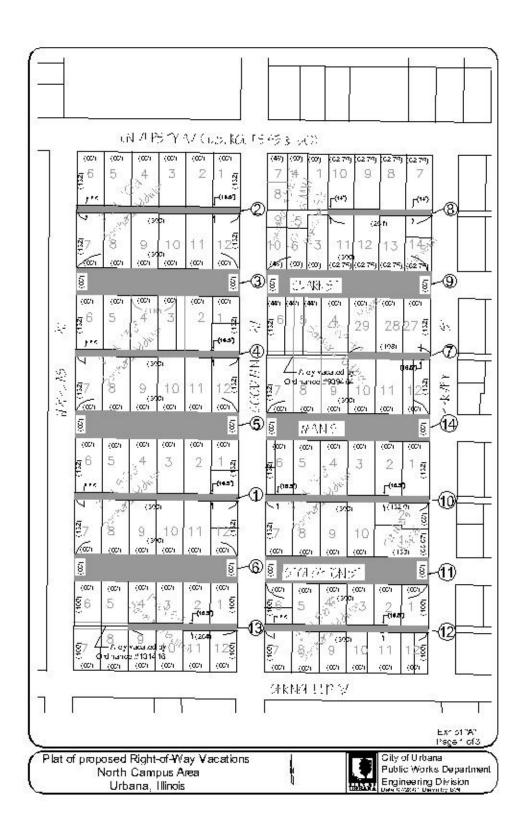
Nancy E. Cantor, Chancellor

CITY OF URBANA

UNIVERSITI OF ILLINOIS	
By:	By:
Craig S. Bazzani, Vice-President and Comptroller	Mayor Tod Satterthwaite
Attest:	Attest:
Michele M. Thompson, Secretary Clerk	Phyllis Clark, City
Approved:	
 Legal Counsel	
_	
Approved:	

# UNIVERSITY OF ILLINOIS FOUNDATION

By:	
-	It's President
Attes	st:
It'	s Secretary



(1)

A portion of the Southese t Quant rof Section 3, I wonship 19 North, Langue 9 Rost of the Inited Principal Marikian, Champaign County History, mean particularly describe 8 as follows:

All of the public alby in Bloch 10 of Suminay Addition, at the union a plat moveled in Dard Encod Bool "Y" at page 208 in the Office of the Encodes of Dard, C hampeign County, Illinois.

Said teartoon taining 6,534 squam first, more or less, all situated in the C through Champsign County, Himoù .

(2)

All of the public effect in State. 40 of States in Addition, as shown as a plac-rate state in Dread Record State. "Y" as page 203 as she Office of the Record of Dreads, Champergo Causey, Theory

(3)

A person of the Clark Sector 8 ghost PP as, in the Southeast Quarter of Section 7, Towark p. 19 North, Barge 9 8 as of the Third Principal Mendius, Charge yn Essine, Illinoir, near gearantiny described a Politice.

All discours of the Clark Serice Righted West, jump before an electric state of Righted West into Affairbook a venue (Interest You can Serici state) occurred to the Clark Serici state of the Clark Ser

Sandemassonewerg P 60 acr. (34, 116 aguest fix t), release of loss, all measured in the Digraf Urbana, Changaugh Change, Birnell

4

A general for South and Dumor of Souton T, Tourning 19 North, Rusey Miller of the Therd Principal Monday, Changuage County, Illinois, next personal system steeds

All of the public alley in Block -1 of Serviney Address, walkeyn saveplas no orded in Good Rossel Book "1" in page 1944 in the CRIT or of the Research of Decay, Changauga County, Block

Su denote crossing 4,51\* square ft or, near or time, all measures in the City of Critera, Changests, Course, III ross

(5)

A gentle of the Arian Street Righted - Way, India Selections (Selection of Science, T., Towark of the New Arian Selection of the Third Principal Article La, Charlege of County, History, Many pure colorly of a critical of Millions.

All despanding when Since (Berenty White Since) Report Way, (you stone or the centry support Way, (you stone or the centry support Way, (you stone or way to the centry support Way, (you will be support when Year (you will be support with support who will be supported by the Since S

Se denote order (mg ): 60 mm (A4, 116 mport Red), more or lose, all messed in the Eligi of Littles, Changaugh Councy, Illinois

**6**)

A parson of the Seaghest Street Right-Filty, in the Southeast (Jauver of Search T. Traviolity) IV Nord, Rings 9 Baseof the Third Principal Mendius, Charapage County, Illiness, more parasitarly described as follows:

will see one of the Consequence Secretarybood Tay, howe because of create the Seglow-Charge in Confedence was come (Beneder). Seen Secretary data was Rejector-Tay in Confedence was seen (Beneder). Seen Secretary and Rejector-Tay in Confedence was reperference; (Beneder). Secretary and seed one of the data of Secretary and Addison to Unitary, area definited of Hiller of the Recondered Decid. There peops: Conney, (Hirmse, to Decid Record Book V' support 144. Seed Rejector-Tay is been peops to the Cold On wordship.

Section converse (0.6) for a plant for  $Q_{\rm c}$  were orders, all a control in the Chylliders, Charges in Courty, Hinco

(7)

A garuna of the Sauthern Quarter of Secure 7, Towarby 19 March, Range 6 Em. of the Third Principal Marchiae, Champage County, Illinois, more periodicity described as follows:

All of the public eller; is 31 act, 44 of Session? Addes as one; previously a season by Cay of Urbane Ordinace Number 929 444, and eller being elleraces is Lea. I, I i and I all 5 files. 44 of Sessioner Addesses and Lea 27, 32 and 42 of Readow Million 5 Hors Subdivisions of Lea 24 and 55 of Mill 78 Busey's Heart Addesses of Chair.

Said a section to any 3,269 Square Feet, so are on less, all a suoved to the City of Urbaso, Champange Causey, Thomas

(8)

A police of the Southers Quarro of Secure 7, Fewering 19 No.th, Reage 9 East of the Third Principal Mendon, Champings County, Thront, one operation of described as

All of the case-way publicative to the block bounded by Conventy Areau can the casely Clock Survey decreased, Clock was a decreased, Clock when the servey and Markey Surveys above Surveys and Surveys Surveys and Surveys Surveys and Surveys Survey



A parament the Class Succe Regiment Way, make Southern Chance of Secure 2, Township 19 Feet, Range 9 Emand the Third Phrampel Marshan, Champarge Causay, Illianus, mars parametric years that in Sillarus:

All this pass of the Clask Serve, Registed Way, I year bear can the cause by Registed Way I not of Considers of Years of Served and the vessely Registed Way I not of Serve y Server, not some such pass of Serves and Address of Served Way Considers of the Police of the Police of Death, Changago Causey, Names, and Death Record Served Years (1885 Served Registed Way Herring assignment, Res. (80 to reside).

Sand uses, communes () (ii) nove (25), l'àtis que la ferui, mane en less, ell susured en des Cuy of Ciberra, Cherrym pe County, Thomas

(10)

A paramo of the Southern Charles of Security 7, Towarby 19 March, Range 9 East of the Third Principal Mandaw, Compage Caucity, Thronty and opening all described as Gallerine

Said was cause one (4,534 Square Fee), assisted less, all sinuscial to the Cury of Urband, Changing Causey, Theory

**(11)** 

A person of the Soughern Set collegin-of-Way, in the Southern () under of Southern T, Township 19 News, Rungs 9 Southern of the Third Phine god World us, Change go Change, Blacks, next generalisty of earlied in 188 on :

All degree for Sungians Secting of They lying took on the country Rejectively is not contactly Rejectively in a different was too (Intently this Sectionardiae vessely Rejectively in a different Section as thereton the chart Section Action Country Addition Contaction Contaction of the Office of Research (Section Section Section Country Addition Contaction for Office of Contaction (Section Section Section

Students consume D&Durre (36, 116 square for §, wast series, side student for Coy of Union, Changage County, Blance



A perconolide Southers Clearer of Section 1, To waiting 19 North, Rurge 9 Beschilde Third fire også Wander, Changag nCourse, Birese, rece garcelarly described as Bilinean

All of the public site yin. Start 66 of Senimary Addition, as shown as uplace recorded in Conditional Record Boat 117° as page 104 in the Effice of the Recorder of Decid, Champury Caurie, Illinois

Said cruces wearing 6.5 1\* equinc Rice, near circles, still a second inside. Croy of Urbana, Chieropagy, County, Illinois

13

A powers of the Southern Quarter of Scatter 9, Township 19 Worth, Reap e 9 East of the Third Private pol Mondrian, Champaign County, Thirds, was a powerfully the author to Sollines.

All of the publication is State 35 of Seminary Addition, one offers vely vacantillay. City of Ciberts Or decrees Yumba 131416, edapted March 2, 1914



A powers of the Mars Survey Righton (Way, in the Southern Que us of Secure 7, Favorbup 19 Marsh, Reage 9 Secure the Third Privaged Mandias, Cheergage County, Tillians, more governing described as follows:

Sada accessora og 8 60 acce (16,1 26 spare foo), concer lest, all navaed to de Cay of Urbane, Champage County, Illians

Exhibit "A" Page 2 of 3

Legal Descriptions of proposed Right-of-Way Vacations North Campus Area Urbana, Illinois

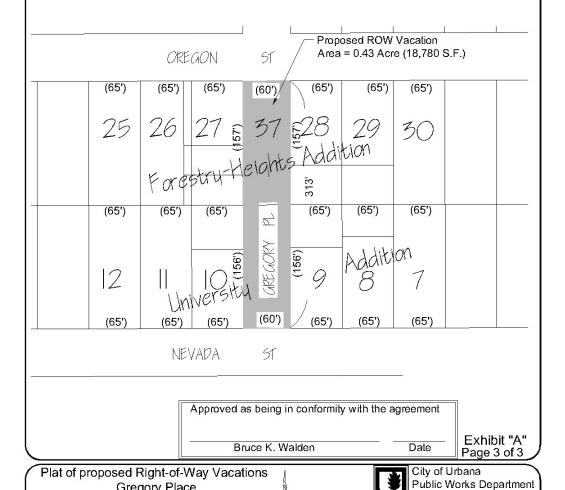


City of Urbana Public Works Department Engineering Division 07/28/01 Drawn by: BWF

A portion of the Gregory Place Right-of-Way, in the Northeast Quarter of Section 18, Township 19 North, Range 9 East of the Third Principal Meridian, Champaign County, Illinois, more particularly described as follows:

All that part of the Gregory Place Right-of Way, lying between the northerly Right-of-Way line of Nevada Street and the southerly Right-of-Way line of Oregon Street, as shown on the plats of University Addition to Urbana, Illinois, as recorded in Plat Book "B", at page 19A and Forestry-Heights Addition to Urbana, Illinois (Lot 37), as recorded in Plat Book "B" at page 192, all in the Office of the Recorder of Dees, Champaign County, Illinois. Said Right-of-Way being sixty feet (60') in width.

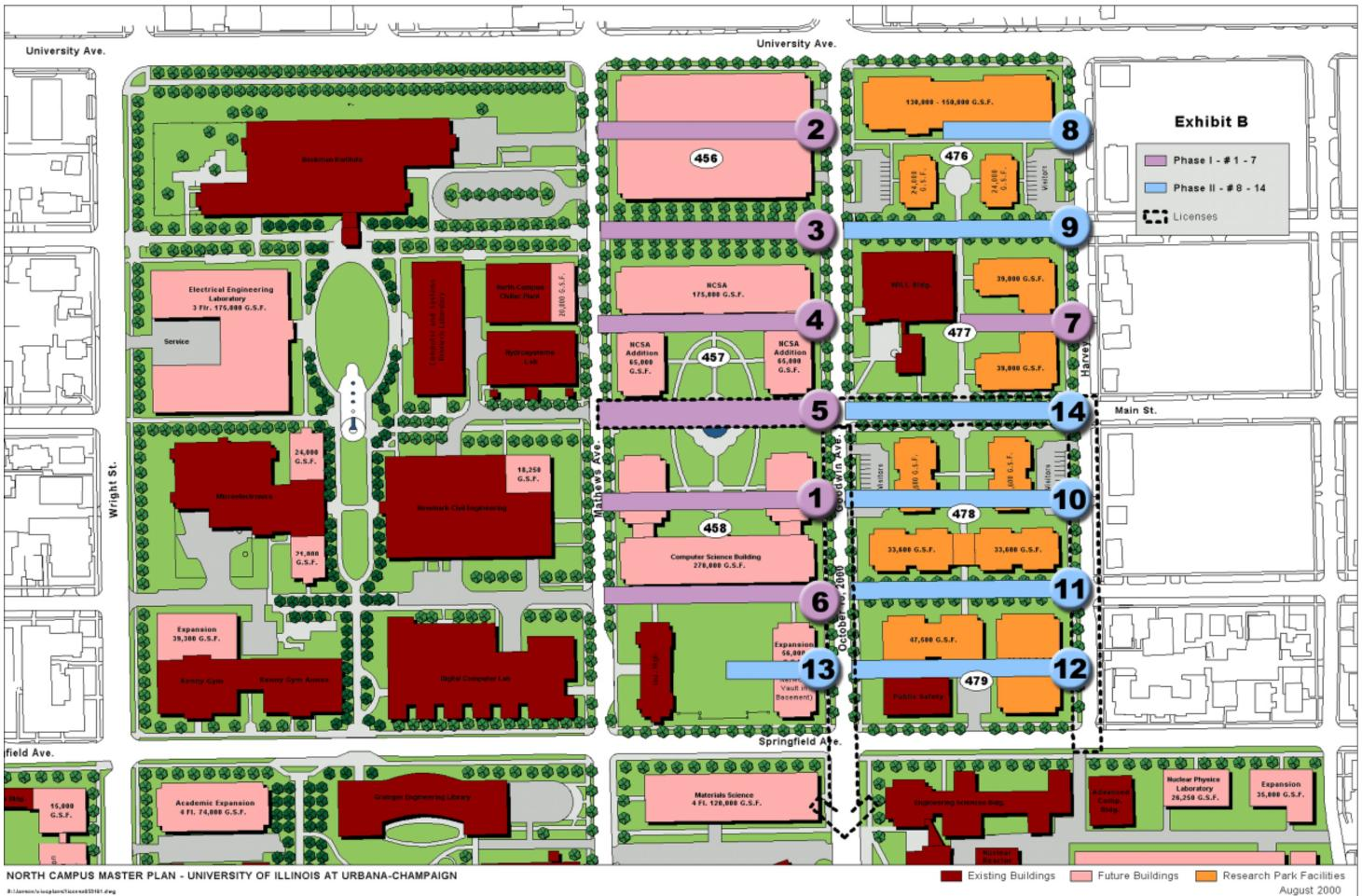
Said tract containing 0.43 acre (18,780 square feet), more or less, all situated in the City of Urbana, Champaign County, Illinois.

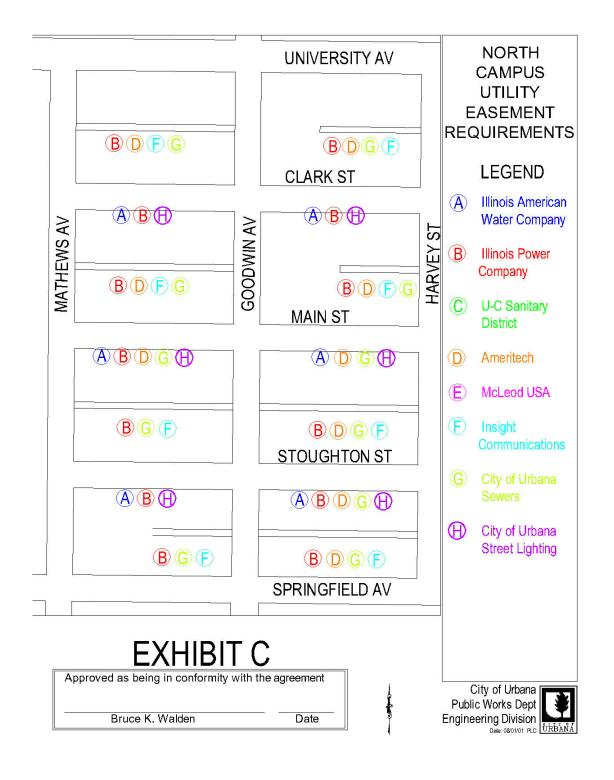


Engineering Division

Gregory Place

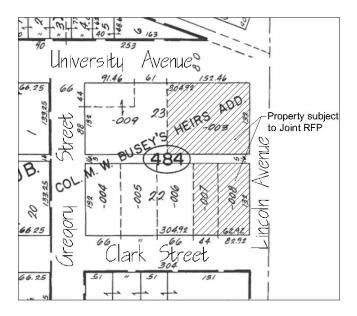
Urbana, Illinois





## Exhibit "D"

The easterly 152.46 feet of Lot 23, and the easterly 106.92 feet of Lot 22, all in Colonel M. W. Busey's Heirs Addition to Urbana.



Approved as being in conformity with	the agreement
Bruce K. Walden	Date

Exhibit "D"